

# Report to Committee Fast Track Application

Planning and Development Division

To:	Planning Committee	•	Date:	October 24, 2016
From:	Wayne Craig Director, Development		File:	RZ 16-740422

Re: Application by 1080593 BC Ltd. for Rezoning at 11740 Williams Road from Single Detached (RS1/E) to Compact Single Detached (RC2)

### Staff Recommendation

That Richmond Zoning Bylaw 8500, Amendment Bylaw 9636, for the rezoning of 11740 Williams Road from "Single Detached (RS1/E)" to "Compact Single Detached (RC2)", be introduced and given first reading.

Wayne Craig

Director, Development

WC:jr Att. 7

REPORT CONCURRENCE			
ROUTED TO:	CONCURRENCE	CONCURRENCE OF GENERAL MANAGER	
Affordable Housing	E.	hetreg	

· .		Staff Report			
ltem		Details			
Applicant	1080593	B.C. Ltd.	· · · ·		
Location	11740 Wi	11740 Williams Road (Attachment 1)			
Zoning	Existing: Single Detached (RS1/E)				
Zoning	Proposed: Compact Single Detached (RC2) (Attachment 2)				
Development Data Sheet	Attachme	nt 3	а. С		
OCP Designation	Neighbou	rhood Residential (Attachment 4)	Complies:	Yes	
Lot Size Policy 5434	Compact Single Detached (RC2) or Coach Houses (RCH1) permitted (Attachment 5)		Complies:	Yes	
Arterial Road Policy	Compact Lots or Coach House		Complies:	Yes	
Floodplain Management Implementation Strategy	Flood indemnity covenant required		Complies:	Yes	
Affordable Housing Strategy Response	Secondary suites on 100% of the two (2) lots proposed		Complies:	Yes	
	North:	Across Williams Road, a single-family "Single Detached (RS1/E)" with vehicle Road.			
Surrounding Development	Across the rear lane, a single-family dwelling on a lot zoned South: "Single Detached (RS1/E)" with vehicle access from Seabrook Crescent.				
	East & Single-family dwellings on lots zoned "Single Detached West: (RS1/E)" with vehicle access from the rear lane.				
Rezoning Considerations	Attachment 7				

### Staff Report

### **Public Consultation**

A rezoning sign has been installed on the subject property. Staff have not received any comments from the public about the rezoning application in response to the placement of the rezoning sign on the property.

Should the Planning Committee endorse this application and Council grant 1<sup>st</sup> reading to the rezoning bylaw, the bylaw will be forwarded to a Public Hearing, where any area resident or interested party will have an opportunity to comment.

Public notification for the Public Hearing will be provided as per the Local Government Act.

### Analysis

### **Transportation and Site Access**

Vehicle access to the proposed lots is to be from the existing rear lane only. No access is permitted from Williams Road, in accordance with Residential Lot (Vehicular) Access Regulation Bylaw No. 7222.

Prior to the issuance of a Building Permit, the applicant is required to submit a Construction Parking and Traffic Management Plan to the City's Transportation Department for review.

### **Tree Retention and Replacement**

The applicant has submitted a Certified Arborist's Report; which identifies on-site and off-site tree species, assesses tree structure and condition, and provides recommendations on tree retention and removal relative to the proposed development. The Report assesses one (1) bylaw-sized tree on the subject property and three (3) street trees on City property.

The City's Tree Preservation Coordinator and Parks Department staff have reviewed the Arborist's Report and have the following comments:

- One (1) 42.4 cm dbh Cypress (Tag # 4) is mostly dead and should be removed and replaced.
- Three (3) Sweetgum trees (Tag # 1-3) located in the City sidewalk to be retained and protected.
- Replacement trees should be specified at 2:1 ratio as per the OCP.

### Tree Protection

Three (3) City-owned trees (Tag # 1-3) located in the sidewalk are to be retained and protected. The applicant has submitted a tree protection plan showing the trees to be retained and the measures taken to protect them during development stage (Attachment 6). To ensure that the trees identified for retention are protected at development stage, the applicant is required to complete the following items:

- Prior to final adoption of the rezoning bylaw, submission to the City of a contract with a Certified Arborist for the supervision of all works conducted within or in close proximity to tree protection zones. The contract must include the scope of work required, the number of proposed monitoring inspections at specified stages of construction, any special measures required to ensure tree protection, and a provision for the arborist to submit a post-construction impact assessment to the City for review.
- Prior to final adoption of the rezoning bylaw, submission to the City of a Tree Survival Security of \$5,600 for the three (3) City-owned trees to be retained.
- Prior to demolition of the existing dwelling on the subject site, installation of tree protection fencing around all trees to be retained. Tree protection fencing must be installed to City standard in accordance with the City's Tree Protection Information Bulletin Tree-03 prior to any works being conducted on-site, and remain in place until construction and landscaping on-site is completed.

### Tree Replacement

The applicant wishes to remove one (1) on-site tree (Tag # 4). The 2:1 replacement ratio would require a total of two (2) replacement trees. The applicant has agreed to plant two (2) trees on each lot proposed; for a total of four (4) trees. The required replacement trees are to be of the following minimum sizes, based on the size of the trees being removed as per Tree Protection Bylaw No. 8057.

No. of Replacement Trees	Minimum Caliper of Deciduous Replacement Tree	Minimum Height of Coniferous Replacement Tree
2	9 cm	5 m
2	6 cm	3.5 m

Prior to final adoption of the rezoning bylaw, the applicant is required to submit a Landscape Plan for both lots prepared by a Registered Landscape Architect, along with a Landscape Security based on 100% of the cost estimate provided by the Landscape Architect for the proposed planting, including the four (4) required replacement trees. The Landscape Plan must comply with the regulations for coach house and compact lot development contained in the Arterial Road Policy in the OCP. A portion of the security will be released after construction and landscaping at the subject site is completed and a landscaping inspection by City staff has been passed. The City may retain the balance of the security for a one-year maintenance period to ensure that the landscaping survives.

### Site Servicing and Frontage Improvements

At future subdivision and building permit stage, the applicant is required to complete the following:

- Payment of the current year's taxes, Development Cost Charges (City and GVS & DD), School Site Acquisition Charge, Address Assignment Fees, and the costs associated with the completion of the required servicing works and frontage improvements as described in Attachment 8.
- Payment to the City, in accordance with the Works and Services Cost Recovery Bylaw No. 8752, Schedule 4, in the amount of \$22,800.73 to recover prior lane improvement construction costs associated with the works and services that have been constructed and financed by the City.

### **Financial Impact**

The rezoning application results in an insignificant Operational Budget Impact (OBI) for off-site City infrastructure (such as roadworks, waterworks, storm sewers, sanitary sewers, street lights, street trees and traffic signals).

### Conclusion

The purpose of this application is to rezone 11740 Williams Road from the "Single Detached (RS1/E)" zone to the "Compact Single Detached (RC2)" zone, to permit the property to be subdivided to create two (2) single-family lots.

This rezoning application complies with the land use designations and applicable policies for the subject site contained within the OCP and the Richmond Zoning Bylaw 8500.

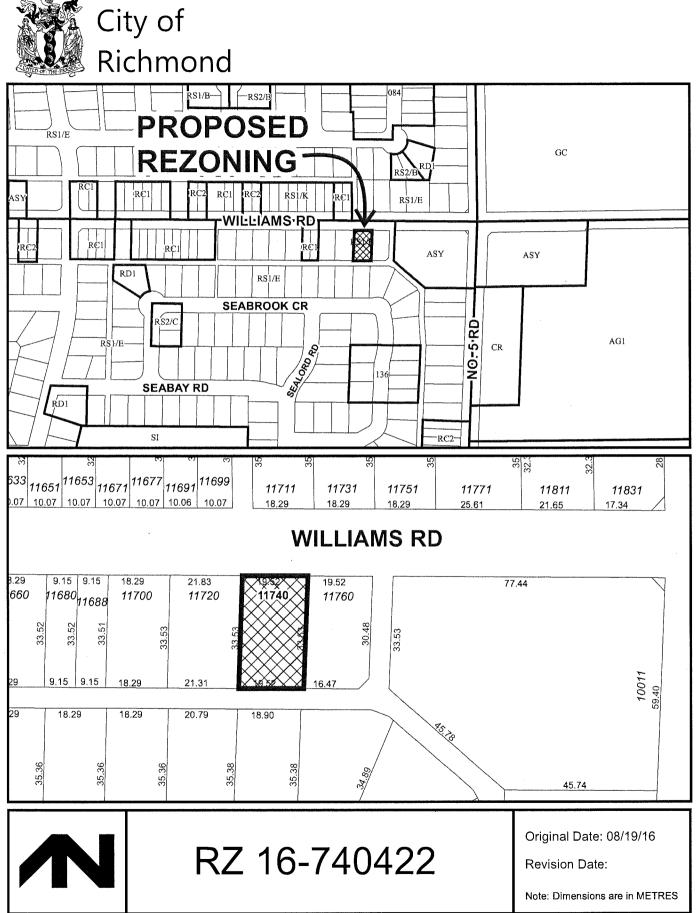
The list of rezoning considerations is included in Attachment 8, which has been agreed to by the applicant (signed concurrence on file).

It is recommended that Richmond Zoning Bylaw 8500, Amendment Bylaw 9636 be introduced and given first reading.

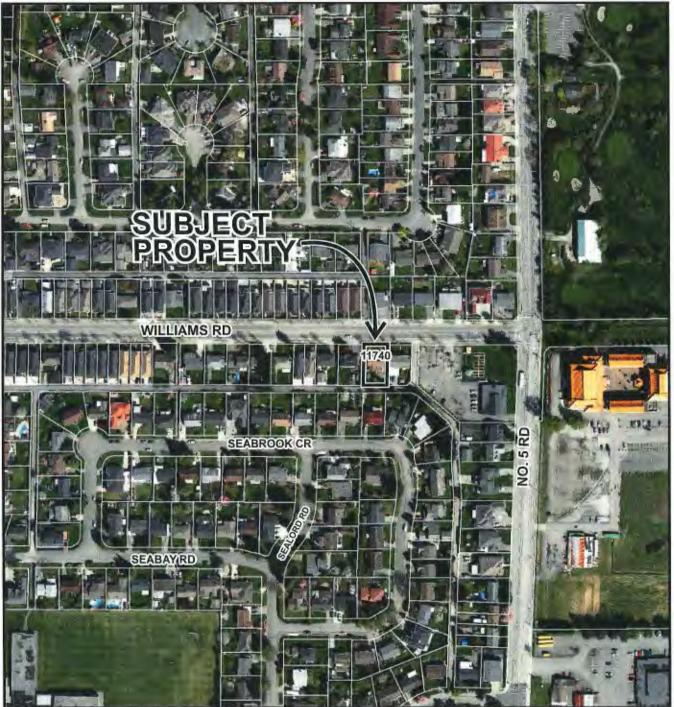
Jordan Rockerbie Planning Technician

JR:rg

Attachment 1: Location Map and Aerial Photo Attachment 2: Proposed Subdivision Plan Attachment 3: Development Application Data Sheet Attachment 4: Shellmont Area Plan Land Use Map Attachment 5: Single Family Lot Size Policy 5434 Attachment 6: Tree Management Drawing Attachment 7: Rezoning Considerations





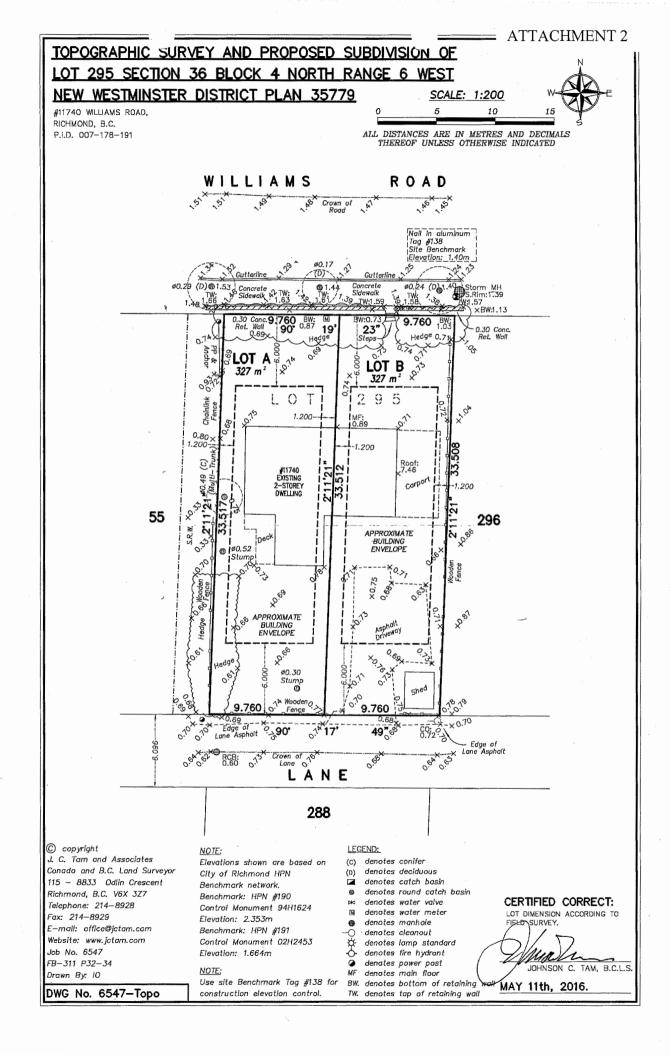




RZ 16-740422

Original Date: 08/19/16 Revision Date:

Note: Dimensions are in METRES





# **Development Application Data Sheet**

**Development Applications Department** 

## RZ 16-740422

### Attachment 3

Address: 11740 Williams Road

Applicant: 1080593 BC Ltd.

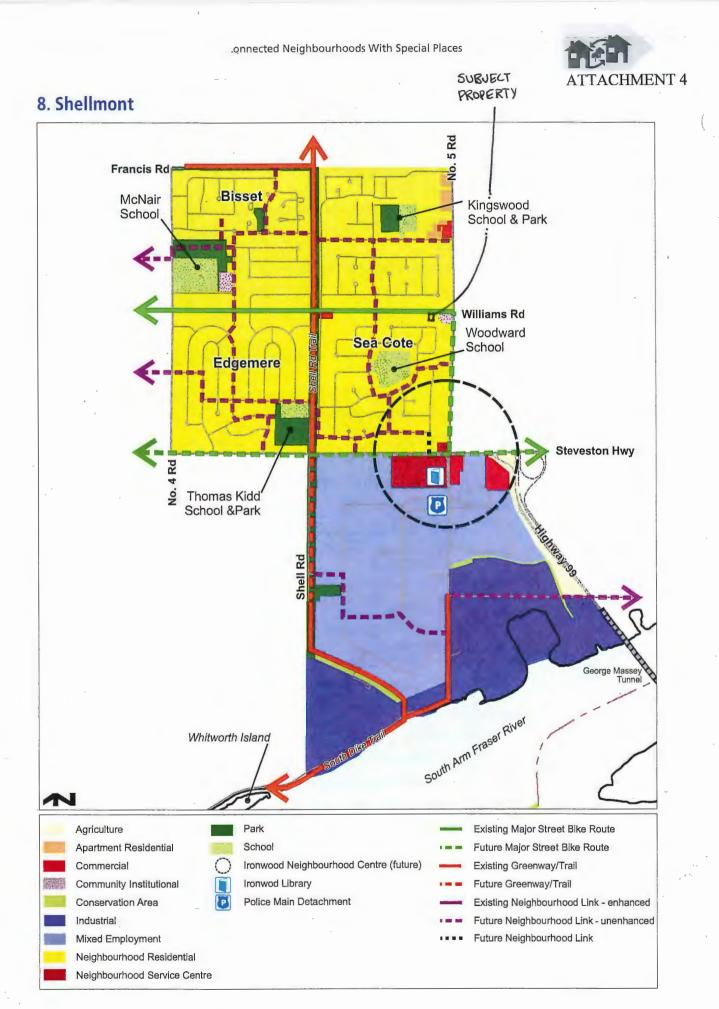
Planning Area(s): Shellmont

	Existing	Proposed
Owner:	1080593 BC Ltd.	To be determined
Site Size (m <sup>2</sup> ):	654 m <sup>2</sup>	Two (2) lots, each 327 m <sup>2</sup>
Land Uses:	One (1) single-family home	Two (2) single-family homes
OCP Designation:	Neighbourhood Residential	No change
702 Policy Designation:	Compact Single Detached (RC2)	No change
Zoning:	Single Detached (RS1/E)	Compact Single Detached (RC2)
Other Designations:	Arterial Road Compact Lot Coach House	No change

On Future Subdivided Lots	Bylaw Requirement	Proposed	Variance
Floor Area Ratio:	Max. 0.60 for lot area up to 464.5 m <sup>2</sup> plus 0.3 for area in excess of 464.5 m <sup>2</sup>	Max. 0.60 for lot area up to 464.5 m <sup>2</sup> plus 0.3 for area in excess of 464.5 m <sup>2</sup>	none permitted
Buildable Floor Area (m <sup>2</sup> ):*	Lot A: Max. 196.2 m <sup>2</sup> (2,111.88 ft <sup>2</sup> ) Lot B: Max. 196.2 m <sup>2</sup> (2,111.88 ft <sup>2</sup> )	Lot A: Max. 196.2 m <sup>2</sup> (2,111.88 ft <sup>2</sup> ) Lot B: Max. 196.2 m <sup>2</sup> (2,111.88 ft <sup>2</sup> )	none permitted
Lot Coverage (% of lot area):	Building: Max. 50% Non-porous Surfaces: Max. 70%	Building: Max. 50% Non-porous Surfaces: Max. 70%	none
Lot Size:	Min. 270.0 m²	327.0 m²	none
Lot Dimensions (m):	Width: 9.0 m Depth: 24.0 m	Width: 9.76 m Depth: 33.51 m	none
Setbacks (m):	Front: Min. 6.0 m Rear: Min. 6.0 m Side: Min. 1.2 m	Front: Min. 6.0 m Rear: Min. 6.0 m Side: Min. 1.2 m	none
Height (m):	Max. 9.0 m	Max. 9.0 m	none

Other: Tree replacement compensation required for loss of significant trees.

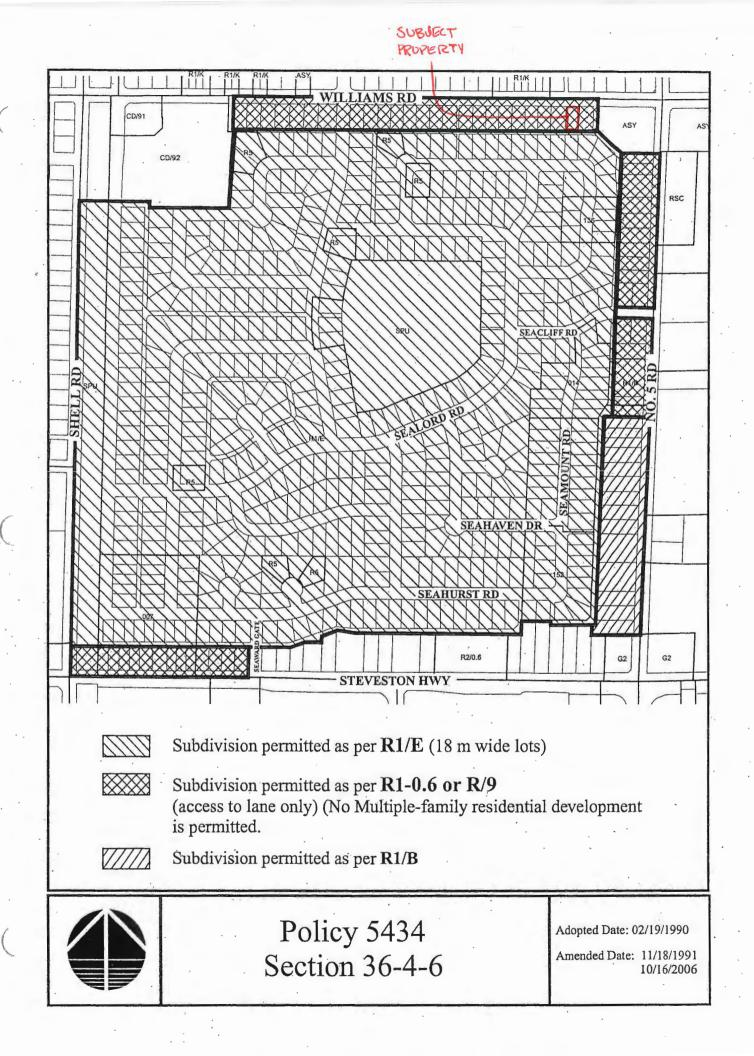
\* Preliminary estimate; not inclusive of garage; exact building size to be determined through zoning bylaw compliance review at Building Permit stage.

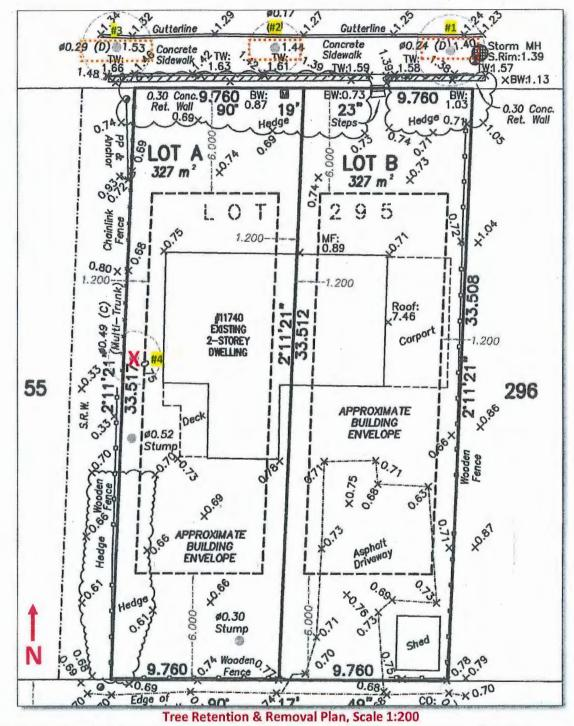


City of Richmond Official Community Plan Plan Adoption: November 19, 2012

ATTACHMENT 5

	City of Richmond	<b>Policy Manual</b>
Page 1 of 2	Adopted by Council: February 19, 1990 Amended by Council: November 18, 1991 Amended by Council: October 16, 2006	POLICY 5434
File Ref:	SINGLE-FAMILY LOT SIZE POLICY IN QU	JARTER-SECTION 36-4-6
	: policy establishes lot sizes in a portion of Sectic Highway, Shell Road, No. 5 Road, and Willia	
	<ol> <li>That properties within the area bounded by Road, and Steveston Highway, in a portion subdivide in accordance with the provision (R1/E), with the exception that:</li> </ol>	of Section 36-4-6, be permitted to
	<ul> <li>a) Properties fronting on Williams Roa properties fronting on Steveston Shell Road, and properties frontin Road to approximately 135 m sou subdivide in accordance with the pr District (R1-0.6) or Coach House I accesses are to the existing re residential development shall <u>not</u> be</li> </ul>	Highway from Seaward Gate to ng on No. 5 Road from Williams th of Seacliff Road to rezone and ovisions of Single-Family Housing District (R/9) provided that vehicle ar laneway only. Multiple-family
	<ul> <li>b) Properties fronting on No. 5 Ro approximately 135 m south of Seac in accordance with the provisions Subdivision Area B (R1/B) provided existing rear laneway only.</li> </ul>	liff Road be permitted to subdivide of Single-Family Housing District,
	<ol> <li>This policy, as shown on the accompanyin the disposition of future rezoning application less than five years, unless changed by the in the Zoning and Development Bylaw.</li> </ol>	ons in this area, for a period of not
•		





SUITABLE REPLACEMENT TREES (Botanical name)	TREE #	TREE SPECIES (Botanical name)	DBH (cm)	SPREAD (m) Radius
Purple Fountain European Beech (Fagus sylvatica 'Purple Fountain')	1	Sweetgum (Liquidambar styraciflua)	24	1.8
Japanese Tree Lilac 'Ivory Silk' (Syringa reticulata 'Ivory Silk')	2	Sweetgum (Liquidambar styraciflua)	20	1.2
n por second a second	3	1.4 (Liquidambar styraciflua)	28	1.8
4	4	Cypress (Chamaecyparis sp.)	60	1.4

Page 5 of 5

# ATTACHMENT 7



# **Rezoning Considerations**

Development Applications Department 6911 No. 3 Road, Richmond, BC V6Y 2C1

### Address: 11740 Williams Road

# File No.: RZ 16-740422

# Prior to final adoption of Richmond Zoning Bylaw 8500, Amendment Bylaw 9636, the developer is required to complete the following:

- 1. Submission of a Landscape Plan, prepared by a Registered Landscape Architect, to the satisfaction of the Director of Development, and deposit of a Landscaping Security based on 100% of the cost estimate provided by the Landscape Architect, including installation costs. The Landscape Plan should:
  - comply with the guidelines of the OCP's Arterial Road Policy and should not include hedges along the front property line;
  - include a mix of coniferous and deciduous trees;
  - include the dimensions of tree protection fencing as illustrated on the Tree Retention Plan attached to this report; and
  - include the four (4) required replacement trees with the following minimum sizes:

No. of Replacement Trees	Minimum Caliper of Deciduous Tree	Minimum Height of Coniferous Tree
2	9 cm	5 m
2	6 cm	3.5 m

If required replacement trees cannot be accommodated on-site, a cash-in-lieu contribution in the amount of \$500/tree to the City's Tree Compensation Fund for off-site planting is required.

- 2. Submission of a Contract entered into between the applicant and a Certified Arborist for supervision of any on-site works conducted within the tree protection zone of the trees to be retained. The Contract should include the scope of work to be undertaken, including: the proposed number of site monitoring inspections, and a provision for the Arborist to submit a post-construction assessment report to the City for review.
- 3. Submission of a Tree Survival Security to the City in the amount of \$5,600 for the three (3) City-owned trees to be retained.
- 4. Registration of a flood indemnity covenant on title.
- 5. Registration of a legal agreement on Title to ensure that no final Building Permit inspection is granted until a secondary suite is constructed on each of the two (2) future lots, to the satisfaction of the City in accordance with the BC Building Code and the City's Zoning Bylaw.

### Prior to Demolition Permit\* issuance, the developer must complete the following requirements:

1. Installation of appropriate tree protection fencing around all trees to be retained as part of the development prior to any construction activities, including building demolition, occurring on-site.

### Prior to Building Permit\* issuance, the developer must complete the following requirements:

- Submission of a Construction Parking and Traffic Management Plan to the Transportation Department. Management
  Plan shall include location for parking for services, deliveries, workers, loading, application for any lane closures, and
  proper construction traffic controls as per Traffic Control Manual for works on Roadways (by Ministry of
  Transportation) and MMCD Traffic Regulation Section 01570.
- 2. Obtain a Building Permit (BP) for any construction hoarding. If construction hoarding is required to temporarily occupy a public street, the air space above a public street, or any part thereof, additional City approvals and associated fees may be required as part of the Building Permit. For additional information, contact the Building Approvals Department at 604-276-4285.

Initial: \_\_\_\_\_

### At Building Permit\* stage, the developer must complete the following requirements:

1. Complete the following servicing works and off-site improvements. These may be completed through a Servicing Agreement\* or a City work order.

### Water Works

- Using the OCP Model, there is a 621 L/s of water available at a 20 psi residual at the Williams Road frontage. Based on the proposed development, the site requires a minimum fire flow of 200 L/s.
- The Developer is required to:
  - Submit Fire Underwriter Survey (FUS) or International Organization for Standardization (ISO) fire flow calculations to confirm the development has adequate fire flow for onsite fire protection. Calculations must be signed and sealed by a Professional Engineer and be based on Building Permit Stage building designs.
- At Developer's cost, the City is to:
  - o Cut and cap, at main, the existing water service connection at the Williams Road frontage.
  - Install two (2) new water service connections off of the existing 300 mm PVC water main along the Williams Road frontage, complete with meters and meter boxes.

#### Storm Sewer Works

- At Developer's cost, the City is to:
  - Cut and cap, at main, the existing storm service connections along the Williams Road frontage and remove the inspection chambers.
  - Install a new storm service connection off of the existing 600 mm storm sewer along the Williams Road frontage, complete with inspection chamber and dual service leads.

#### Sanitary Sewer Works

- At Developer's cost, the City is to:
  - Cut and cap, at the inspection chamber, the existing sanitary service connection along the east-west lane frontage.
  - Install a new sanitary service connection off of the existing 150 mm AC sanitary sewer along the eastwest lane frontage, complete with inspection chamber and dual service leads.

#### Frontage Improvements

- The Developer is required to:
  - Coordinate with BC Hydro, Telus, and other private communication service providers
    - When relocating/modifying any of the existing power poles and/or guy wires within the property frontages.
    - To determine if above ground utility structures are required, and coordinate their locations (e.g. Vista, PMY, LPT, Shaw cabinets, Telus kiosks, etc.). These should be located onsite.
  - Pay to the City \$22,800.73 to recover lane improvement construction costs associated with the works and services that have been constructed and financed by the City, in accordance with the Works and Services Cost Recovery Bylaw No. 8752, Schedule 4.

#### Note:

- \* This requires a separate application.
- Where the Director of Development deems appropriate, the preceding agreements are to be drawn not only as personal covenants of the property owner but also as covenants pursuant to Section 219 of the Land Title Act.

Initial:

All agreements to be registered in the Land Title Office shall have priority over all such liens, charges and encumbrances as is considered advisable by the Director of Development. All agreements to be registered in the Land Title Office shall, unless the Director of Development determines otherwise, be fully registered in the Land Title Office prior to enactment of the appropriate bylaw.

The preceding agreements shall provide security to the City including indemnities, warranties, equitable/rent charges, letters of credit and withholding permits, as deemed necessary or advisable by the Director of Development. All agreements shall be in a form and content satisfactory to the Director of Development.

- Additional legal agreements, as determined via the subject development's Servicing Agreement(s) and/or Development Permit(s), and/or Building Permit(s) to the satisfaction of the Director of Engineering may be required including, but not limited to, site investigation, testing, monitoring, site preparation, de-watering, drilling, underpinning, anchoring, shoring, piling, pre-loading, ground densification or other activities that may result in settlement, displacement, subsidence, damage or nuisance to City and private utility infrastructure.
- Applicants for all City Permits are required to comply at all times with the conditions of the Provincial *Wildlife Act* and Federal *Migratory Birds Convention Act*, which contain prohibitions on the removal or disturbance of both birds and their nests. Issuance of Municipal permits does not give an individual authority to contravene these legislations. The City of Richmond recommends that where significant trees or vegetation exists on site, the services of a Qualified Environmental Professional (QEP) be secured to perform a survey and ensure that development activities are in compliance with all relevant legislation.

Signed

Date

# **Bylaw 9636**

CITY OF RICHMOND APPROVED

APPROVED by Director or Solicitor

í.l



# Richmond Zoning Bylaw 8500 Amendment Bylaw 9636 (RZ 16-740422) 11740 Williams Road

The Council of the City of Richmond, in open meeting assembled, enacts as follows:

1. The Zoning Map of the City of Richmond, which accompanies and forms part of Richmond Zoning Bylaw 8500, is amended by repealing the existing zoning designation of the following area and by designating it **"COMPACT SINGLE DETACHED (RC2)"**.

P.I.D. 007-178-191 Lot 295 Section 36 Block 4 North Range 6 West New Westminster District Plan 35779

2. This Bylaw may be cited as "Richmond Zoning Bylaw 8500, Amendment Bylaw 9636".

A PUBLIC HEARING WAS HELD ON

SECOND READING

THIRD READING

OTHER CONDITIONS SATISFIED

ADOPTED

MAYOR

CORPORATE OFFICER

NOV 1 4 2016