

Report to Development Permit Panel

To:

Development Permit Panel

Date:

November 14, 2016

Wayne Craig

File:

DP 16-741981

From:

Director of Development

Re:

Application by Townline Gardens Inc. for a Development Permit at

10780 No. 5 Road

Staff Recommendation

That a Development Permit be issued which would:

- 1. Permit the construction of one (1) 10-storey residential building and three (3) 3-storey residential buildings at 10780 No. 5 Road on a site zoned "Commercial Mixed Use (ZMU18) – The Gardens (Shellmont)"; and
- 2. Vary the provisions of Richmond Zoning Bylaw 8500 to:
 - For the most westerly building (Building E1), increase the maximum height over (a) a parkade structure from six (6) storeys and 25.0 m, to ten (10) storeys and 33.6 m: and
 - (b) For the most westerly building (Building E1), increase the allowable projection of unenclosed balconies into a side yard setback abutting the Agricultural Land Reserve, from a maximum of 0.9 m to 1.8 m.

Wayne Craig

Director of Development

WC:hc

Att.

Staff Report

Origin

Townline Gardens Inc. has applied to the City of Richmond for permission to develop one (1) 10-storey residential building (Building E1 – 'The Dahlia') and three (3) 3-storey residential buildings (Building F1/F2/F3 – 'The Jasmine') all above an underground parkade. The development would have 180 housing units in total: Building E1 would have 157 apartment units; and Buildings F1/F2/F3 would have 23 townhouse units.

'The Gardens' is a mixed-use development located at the northeast corner of Steveston Highway and No. 5 Road that has occurred in Phases 1-3 (Attachment 1). Council approved the rezoning (RZ 08-0450659) for the overall development on July 25, 2011. 'The Gardens' site was rezoned from "Service Station District (G2)", "Botanical Garden District 1 (BG1)" and "Botanical Garden District 2 (BG2)" to "Commercial Mixed Use (ZMU18) – The Gardens (Shellmont)" through Zoning Bylaw 8500 Amendment Bylaw 8532. The vision is a 'Garden City' with compact, transit-oriented development, pedestrian-friendly streetscapes and small shops and restaurants within a landscaped setting of common gardens including urban agriculture areas.

Significant requirements and contributions were secured at the time of rezoning that included:

- 12.2 acre 'Agricultural-Park' dedication and the park design;
- 5 % of total residential floor area as affordable housing units;
- A City-owned 37 space child care facility in an upgraded existing building;
- Agricultural Land Reserve (ALR) setback and landscape buffer;
- Enhancement of an existing Riparian Management Area (RMA);
- On-site public art;
- Construction of a north-south and an east-west internal road; and
- Upgrades to the No. 5 Road frontage and existing infrastructure.

The "Commercial Mixed Use (ZMU18) – The Gardens (Shellmont)" Zone permits development of the overall site up to a maximum density of 1.43 FAR, provided that commercial use does not exceed 9.000 m² and that residential use does not exceed 53,511 m².

The Development Permit (DP-10-544504) for Phase 1 was issued in 2011 and Buildings A and B along Steveston Highway are built. The Development Permit (DP-13-641796) for Phase 2 was issued in 2014 and Building D along No. 5 Road is under construction.

In June 2016, Council approved a Development Permit (DP 15-708397) for Phase 3 for two (2) eight-storey residential buildings (Building E1 – 'The Dahlia' and Building E2 – 'The Calla') and one (1) four-storey residential building (Building F – 'The Jasmine). This Development Permit includes two variances: one for building height and the other for projection of balconies into a side yard setback abutting an agricultural landscape buffer. Construction of Building E2 ('The Calla') will occur under DP 15-708397 and the issuance of a Building Permit is pending.

The applicant has applied for a new Development Permit (DP 16-741981) for the remainder of the site development (Building E1 – 'Dahlia' and Building F – 'Jasmine') through a revised

scheme that minimizes the number of housing units adjacent to the future Highway 99 road interchange. This would be achieved through replacing one (1) four-storey apartment building (Building F – 'Jasmine') with a cluster of three (3) three-storey townhouse buildings (Buildings F1/F2/F3 – 'Jasmine'). Additionally, the surplus floor area would be redistributed to Building E1 ('Dahlia') through an increase in height from eight storeys and 26.9 m to ten storeys and 33.53 m. A new variance is required to permit the proposed increased height, which exceeds the maximum six-storey (25 m) in the "Commercial Mixed Use (ZMU18) – The Gardens (Shellmont)" Zone. A second variance is required for the projection of balconies into the agricultural landscape buffer, which is identical to the previously approved variance for Building E2 ('Calla') (DP 15-708397).

This proposal for Phase 3 is the fourth Development Permit for the overall development project.

Surrounding Development

North: A 12.2 acre dedicated 'Agricultural Park' zoned "Agriculture and Botanical Show

Garden (ZA3) - Fantasy Gardens (Ironwood)".

South: Building A and Building B in Phase 1 of 'The Gardens' are immediately south of

proposed Building E1, Building E2 and Building F across the traffic end point at

the east end of the internal east-west shopping high street.

East: Beyond the development site is Highway 99, separated from the development site

by a tall, evergreen hedge (within the subject site) and a large drainage ditch (within the highway right-of-way). Properties to the east of Highway 99 are

agricultural.

West: Across No. 5 Road is an established, single-family neighbourhood with lots

fronting No. 5 Road zoned "Single Detached (RS1/E)" and a townhouse project

zoned "Low Density Townhouse (RTL4)" that fronts onto No. 5 Road.

Development Information

The proposal to develop one (1) mid-rise (10-storey) apartment building and three (3) low-rise (three-storey) townhouse buildings, is generally consistent with 'The Gardens' master plan that was presented to Council at the time of the rezoning (RZ 08-0450659). Vehicle access was provided to the site in Phase 1 of the overall development and includes a right-in only access from Steveston Highway, and a two-way access from the signalized intersection at No. 5 Road. Pedestrians enter the site from points along No. 5 Road and Steveston Highway and two (2) public paths which will eventually connect the overall subject site to the 'Agricultural Park'.

The attached Development Application Data Sheet (Attachment 2) provides a comparison of the proposed development data with the relevant Bylaw requirements.

Related Policies and Bylaws

Official Community Plan (OCP)

The subject site is designated as "Limited Mixed Use" in the Official Community Plan (OCP), and the proposal is consistent with the vision for the area as medium-density, mid-rise housing with limited commercial, industrial, office, institutional or community uses. This application also complies with Shellmont Area Plan "Ironwood Sub-Area" policies and design guidelines.

Flood Plain Designation and Protection (Bylaw 8204)

In accordance with the Flood Management Strategy, registration of a Flood Indemnity Covenant has been secured as a condition of the rezoning.

Affordable Housing Strategy

In accordance with the Affordable Housing Strategy, the applicant is required to provide 5% of total residential floor area as affordable housing units which for Phase 3 are 16 units in total. In the previously approved Development Permit application (DP 15-708397) for Phase 3, the applicant's proposal had the distribution of 16 units as follows:

- Buildings E1 and E2 together would have one (1) studio; one (1) accessible one-bedroom; five (5) two-bedrooms: and six (6) three-bedrooms;
- Building F would have one (1) two-bedroom and two (2) three-bedrooms.

The current proposal is to redistribute the affordable housing units previously located in Building F as follows:

- Building E1 will have have one (1) accessible one-bedroom; six (6) two-bedrooms; and five (5) three-bedrooms;
- Building E2 would have four (4) three-bedrooms (approved in DP 15-708397);
- Building F would have no affordable housing units.

The following is a chart that compares the current Housing Covenant and the proposed changes.

	Previous DP 15-708397	Current DP 16-741981
Studio	1	0
Accessible 1-Bedroom	1	1 (Building E1)
1-Bedroom	0	0
2-Bedroom	6	6 (Building E1 = 6)
3 Bedroom	8	9 (Building E2 = 4, Building E1 = 5),
Total area of units (ft ²)	14,260 ft ²	14,716 ft ²

The affordable housing units in Building E2 ('Calla') are unaffected by this proposal and the affordable housing units in Building E1 ('Dahlia') are identified in the interior plans for the current proposal (DP 16-741981). The existing Housing Covenant must be amended to redistribute the 16 units and this amendment is included in the Development Permit conditions. As the Housing Agreement would remain the same, it is not necessary to amend the Housing Agreement Bylaw.

OCP Accessibility Policy

The proposal includes 15 out of 16 affordable housing units that would meet basic universal access design requirements to be easily adaptable to accommodate a resident in a wheelchair. These single-storey units are required to incorporate all accessibility provisions in the Basic Universal Housing Features section of Richmond Zoning Bylaw 8500.

The proposed development includes one (1) barrier-free unit in Building E1 to be designed to be fully accessible at the time of construction for a resident in a wheelchair.

OCP Crime Prevention Through Environmental Design (CPTED)

The development proposal will include standard CPTED features as articulated by the applicant in the Development Permit plans. For example, the size of the apartment buildings will ensure there are many sets of 'eyes on the street', and access to the underground parkade is restricted.

Public Art Program (Policy 8703)

Rezoning conditions for The Gardens included the provision of public art for all phases. Artist Joel Berman delivered two pieces for Phases 1 and 2. The remaining amount for Phase 3 was \$143,419, which was secured prior to the issuance of the previous Development Permit (DP 15-708397) through a Letter of Credit with a letter from the applicant that commits to the timeframe for the production and installation of public art.

Childcare Facility

In accordance with the rezoning conditions, registration of a legal agreement for the City-owned childcare facility was required prior to zoning bylaw adoption. The conditions of the earlier Phase 3 Development Permit (DP 15-708397) included the release and replacement of this agreement with a Restrictive Covenant (RC) to secure a construction agreement. The construction agreement has since been registered on title and includes plans, a budget and the completion and occupancy of the childcare facility, which must occur prior to occupancy of any Phase 3 building (DP 15-708397/ DP 16-741981).

Agricultural Landscape Buffer Zone and Maintenance Plan

The applicant is proposes no changes to the agricultural landscape buffer from the earlier Phase 3 application (DP 15-708397). Registration of a legal agreement for an Agricultural Landscape Buffer Zone and Maintenance Plan was also required as a condition of the rezoning. The legal

agreement terms required that the applicant provide a plan with the appropriate details for the buffer zone between the north property line of the subject site and the 'Agricultural Park'. Prior to the issuance of the previous Development Permit (DP 15-708397), the agreement was released and simultaneously replaced with a RC with the landscape plan and maintenance provisions and a Statutory Right-of-Way to allow for the City to maintain the buffer area in the event that the strata corporation does not fulfill legal obligations for maintenance. Costs for the landscaping plan were included in the landscaping estimate for the subject site and were a component of the landscaping security.

Riparian Management Area Landscape and Maintenance Plan

The current proposal does not include any changes to the Riparian Management Area (RMA) along the east edge of the subject site. At the time of rezoning, the conditions included the registration of a legal agreement for a RMA Landscape and Maintenance Plan, prior to the bylaw adoption. This required that the applicant engage a qualified environmental professional (QEP) to prepare a plan to enhance the RMA in the short-term and preserve and maintain the RMA over the long-term. The RMA is partially located along the east edge of the subject site and partially on the Ministry of Transportation and Infrastructure (MoTI) lands along the Highway 99 corridor. The applicant's QEP prepared the RMA plan, including the MoTI portion, and the applicant agreed to cover all costs for the works through security for the off-site improvements. Prior to the issuance of the previous Development Permit (DP 15-708397), the agreement was released and replaced with a registered RC with the RMA plan and a Statutory Right-of-Way to allow for the City to maintain the RMA should the strata corporation not fulfill the legal obligations for long-term maintenance.

Noise and CHMC Standards

Registration of a legal agreement for noise attenuation was required as a condition of the rezoning. As per its requirements, the applicant has provided an acoustical engineering report which assesses that the proposed apartment and townhouse designs for Phase 3 (DP 15-708397/DP 16-741981) will meet all of the applicable CMHC standards for mitigation of traffic-related noise. It should be noted that this report was based on the most recent available data for future conditions for Highway 99 as part of the George Massey Tunnel Replacement (GMTR) project.

Rezoning and Public Hearing Results

The Public Hearing for the rezoning application was held on October 19, 2009. While no objections to the proposed development were raised, some concerns were expressed about the traffic impact in the immediate vicinity. As a result, improvements were made in Phase 1 of 'The Gardens' to the Steveston Highway and No. 5 Road intersection and a new signalized intersection was introduced along No. 5 Road at the entry to the subject site.

Public Consultation

As The Gardens master plan vision at the time of rezoning was mid-rise buildings between four and six storeys, the applicant held an Open House on September 13, 2016, to gather feedback on the proposal primarily with respect to the height variance for the ten-storey apartment building.

The applicant has provided a report that summarizes the steps taken in the public consultation (Attachment 3) and the feedback results. As stated in this report, a Public Notice was sent to households within an identified mail-out area, and a survey was available at the event. There were 43 public participants at the Open House and six (6) individuals completed the survey: four (4) respondents indicated support and two (2) had concerns related to traffic circulation at the intersections of Highway 99 and Steveston Highway and Steveston Highway and No. 5 Road. Verbal comments included similar concerns about traffic conditions and noise impacts. Other feedback focused on the ten-storey apartment and ranged from support for creation of a dense urban environment to the visual prominence of the building as seen from the neighbourhood to the north and west, and the future park to the north.

Zoning Compliance/Variances

The proposed scheme attached to this report has satisfactorily addressed urban design issues and responded to staff comments in the review process for this Development Permit application. The proposal is generally consistent with applicable sections of the Official Community Plan (OCP) Bylaw 9000 and Schedule 2.8A – Shellmont Area – Ironwood Sub-Area Plan in the OCP Bylaw 7100 including site-specific design guidelines. Two (1) zoning variances are required as below.

The applicant requests to vary the provisions of Richmond Zoning Bylaw 8500 to:

(a) For the most westerly building (Building E1), increase the maximum height over a parkade structure from six (6) storeys and 25.0 m, to ten (10) storeys and 33.6 m.

Staff support the variance for building height because the relocation of residential floor area away from the future Highway 99 road interchange would significantly improve liveability for the more residents than the previous proposal. Additionally, the form and massing of Building E1 ('Dahlia') has been designed to minimize the visual impact of the increased height as seen from the internal high-street, the future park to the north, and the neighbourhood to northwest.

(b) For the most westerly building (Building E1), increase the allowable projection of unenclosed balconies into a side yard setback abutting the Agricultural Land Reserve, from a maximum of 0.9 m to 1.8 m.

This regulation is part of the zone to protect farm uses in the ALR. The adjacent lands are located within the ALR but are not farmed as the property is dedicated to the City as a park. Staff support the proposed variance because the projection of unenclosed balconies further into the north (side) setback would help to connect the occupants of the apartment units to the people and activities in the park, and thereby promote animation. The balcony projections into the side setback would have no adjacency or other negative impacts, given the dwelling units would be facing a park and not sensitive land uses (e.g. adjacent residential buildings).

Urban Design Response

Advisory Design Panel Comments

The Advisory Design Panel recommended support for this Development Permit application. A copy of the relevant excerpt from the Advisory Design Panel Minutes from October 19, 2016 is attached (Attachment 3). The design response from the applicant is included immediately following the specific Design Panel comments and is identified in 'bold italics'.

Analysis

Conditions of Adjacency and Streetscape

The proposed design of Building E1 and Buildings F1/F2/F3 respect adjacent properties and neighbouring land uses to ensure urban design is well-suited to the site in the following ways.

- Buildings E1 would have some shadow impacts on the 'Agricultural-Park' and nearby neighbourhood to the northwest but these are limited to the winter months.
- The proposed development would not have a negative impact on public views from the 'Agricultural Park', looking south:
 - The increased height for Building E1 would not change the appearance of the building at eye level as seen from the future park. Also the larger step backs in building form of the north elevation and the choice of white for exterior finishes would serve to lighten the building's appearance.
 - Though the above-grade exterior of the parking roof deck would be visible along the north edges of the subject site, the 'blank wall' appearance would be softened through plantings in the Agricultural Buffer and trees in the front of Building F1.
- The views of Buildings F1/F2/F3 from Highway 99 would be somewhat screened from view due to the existing tall, evergreen hedge.
- The relationships between Buildings E1, E2 and F2/F3 would form a north streetscape:
 - Building E1 would complete the sense of enclosure with Building D along the internal road and the L-shaped mirroring of Buildings E1 and E2 would create the edges of an enclosed plaza between the two buildings.
 - The creation of three-storey brick veneer 'frame' along the south elevations of Buildings E1 and E2 would be complementary to the height of the commercial storeys along the north elevations of Buildings A and B. Together these four buildings would form the streetscape along an internal east-west retail street.
 - The three-storey height of Buildings F2 would complement the three-storey podium of Building E2 and their respective east/west elevations would add a sense of enclosure around the 'pedestrian mews'.

Site and Functional Planning

• This site is located at an important southern gateway to Richmond from Highway 99 where the vision for multi-storey (above a parkade structure) mixed-use commercial and

- residential built forms spread throughout the site was intended to provide the genesis for a new neighbourhood along the north side of Steveston Highway.
- The original development vision included seven buildings all located on an internal east-west 'high street' on top of the parking roof deck with apartments above ground-level commercial spaces. This pedestrian-scale retail street incorporates a variety of store frontages, a limited amount of surface parking, wide sidewalks, raised crosswalks, decorative paving and other special features intended to create an enjoyable pedestrian experience and to contribute to a vibrant 'urban village'.
- The proposed site plan for Buildings E1, E2 and F1/F2/F3 is generally consistent with the overall vision to create a vibrant, mixed-use, 'urban village'.
 - The public realm between Buildings E1 and E2 and between Building E2 and Building F2 would consist of high-quality gardens, courtyards, plazas, and the 'pedestrian mews' connecting to the 'Agricultural Park' with trees, shrubs, plantings, outdoor seating and viewing areas that are appropriately detailed.
 - The site orientation of Building F2 in relation to Building E2 would create a generous 'mouth' at the south edge of the pedestrian mews and the 'funnel' effect would encourage pedestrians to move toward the plaza at the north end of the mews and to cross over the 'grand staircase' and Agricultural Landscape Buffer and into the 'Agricultural Park'.
 - Interruption of the public realm at the vehicle entry point to the underground parkade, along the west elevation of Building E1, would be softened through extensive plantings along the road and the private patios.
 - Pedestrian connectivity would be further achieved through the completion of the sidewalk along the north side of the road between Buildings E1, E2 and F2/F3.

Parking and Loading

- In Phase 1, the applicant provided a parking study and proposed a suite of transportation demand management (TDM) measures that Transportation staff accepted as sufficient to support a 10% reduction in the on-site parking requirements for the overall development.
- All required commercial spaces for the overall development were provided in Phase 1, and these stalls are shared as unassigned residential visitor parking for Phases 1 and 2.
- Vehicle parking stalls for Phase 3 (DP 15-708397/DP 16-741981) are based on the 10% reduction in ratios for apartment, townhome and affordable housing spaces, small car stalls, accessible and visitor spaces and loading spaces.
 - It should be noted that ten (10) surface parking stalls to the north of Building F3 will be dedicated for the exclusive use of townhouse residents. Registration of a legal agreement on title for this purpose is required prior to Development Permit issuance.
- Class 1 and Class 2 bicycle parking facilities also comply with the Bylaw requirements:
 - All required visitor bicycle racks were provided in Phase 1;
 - Phase 3 bicycle storage units would be located in the bike pavilion/parking structure that will be reserved for the use of residents in Building E2 ('Calla') and Building E1 ('Dahlia'). A legal agreement to secure the proposed cross-access is required, prior to the subdivision of the subject site ('Lot 2') into separate parcels.

• Phase 3 vehicle parking stalls would be provided partly in the underground parkade, and partly in the above-ground bicycle pavilion/parking structure to the east of Building F3.

Architectural Form and Character

- One central principle in the design guidelines for Shellmont Area Ironwood Sub-Area is the 'pedestrian-first orientation' that would be achieved through the design as follows:
 - Buildings E1:
 - This ten-storey building would mirror the L-shaped Building E2, which together would form an enclosed plaza and gardens as described above.
 - Some units would have individual entrances and others would have patios that would connect the private and public realms.
 - The form and massing would be stepped back at the sixth storey on all elevations where the building would terrace back at the 7th-10th storeys. The six-storey base would create a sense of human-scale and progressively stepping back would further help to reduce the pedestrians' experience of the bulk, size and scale through the creation of a 'bottom, middle and top'.
 - Buildings F1/F2/F3:
 - Building F2 is sited at an angle to frame the 'pedestrian mews' and each unit has an angled façade which would connect the residents to the 'street' and complements the angled balconies along the east side of Building E2.
 - Garage entrances are blended with upper storeys through the continuity of materials, texture and colours.
- Although the architectural features and expression of Buildings E1 and E2 are distinct from Buildings F1/F2/F3, they are well-integrated with the overall development. The podium along the south elevation of Buildings E1 and E2 takes cues from the datum line of the commercial storey of Buildings A and B and the finishes and palettes on both sides of the retail street would be complementary.

Landscape Design and Open Space Design

- As part of the rezoning, the applicant was required to dedicate approximately 12.2 acres
 as an 'Agricultural Park' that will include trails, play areas, ponds, community gardens,
 horticultural and agricultural interpretive facilities in the various garden areas.
- Phase 1 and 2 provided a high quality of hard and soft landscape design, materials, detailing and furnishings. All soft landscape areas have an automatic irrigation system. Landscaping the internal road between Building D and E1 included 1.5 m wide boulevard planting strips with street trees and grass and 2.0 m wide sidewalks on both sides, which will also provide future pedestrian access to the 'Agricultural-Park'.
- Phase 3 landscaping would include the following:
 - The courtyard between Buildings E1 and E2 would have five zones: a large amenity garden with a simple sheet of lawn and water feature; a summer flower

garden; a children's play area; a covered outdoor dining area and large semiprivate patios for the units facing the common spaces.

- The pedestrian mews would have a linear path with textured concrete pavers in a charcoal colour alongside grasses and other plantings that would visually and physically connect the mews to the semi-private patios of Buildings E2 and F1/F2. Its south end would have a trellis structure with seating oriented to north, and way-finding to the staircase and ramp to provide universal access to the park.
- The bike pavilion has a green roof that would be accessible to townhouse residents as a common garden area.
- The Agricultural Landscape Buffer Area would have cedar hedging and a variety of thorny plantings that would serve as an effective barrier between the ALR buffer and the development site, while providing an attractive landscape strip when seen from the park and Buildings E1, E2 and F1/F2/F3.

It should be noted that the landscape architecture remains the same from the earlier Phase 3 application (DP 15-708397) except for the removal of the dog park in the northeast section of the site plan. This was removed to anticipate the future land expropriation tied to the GMTR project. However, the proposal remains consistent with the site-specific design guidelines to provide a 'garden setting' with extensive outdoor amenity spaces.

Conclusions

The proposed design is responsive to the City of Richmond's urban design objectives within the Ironwood Sub-Area of the Shellmont neighbourhood, and is generally consistent with the master plan that was presented to Council at the time of rezoning. The siting of the proposed buildings and their respective forms, massing and heights would complete the envisioned streetscapes and urban design pattern of the central spine (i.e. retail street) courtyards, gardens, a large plaza (i.e. the south end of the mews) and pedestrian connections to the 'Agricultural Park'. The proposed architectural styles, features and exterior finishes are also complementary to the mixed-use buildings on Steveston Highway, and the apartment building which faces No. 5 Road.

As the proposal would meet the design guidelines, staff recommend that the Development Permit be endorsed and issuance by Council is recommended.

Helen Cain

Helen Cain Planner 2 (604-276-4193)

HC:cas

Attachment 1: Context Plan for Phases of The Gardens Development

Attachment 2: Data Sheet

Attachment 3: Report for Public Open House on Phase 3 Development Permit with Variances, September 13, 2016, prepared by Townline Gardens Inc.

Attachment 4: Advisory Design Panel Minutes & Applicant Responses (inserted in bold italics)

The following are to be met prior to forwarding this Development Permit application to Council for approval:

1. Amendment of the existing CA5244228 and CA5244229 on Lot 2 in the Land Title Office, to provide the number of affordable housing units, together with their types, sizes (averages in Table 1; minimums in Table 2), and unit mix, to the satisfaction of the City according the following schedule:

Table 1

Phase	Unit Type	No. of Units	%	Average Unit Size	Total Amount (ft²)
	Studio	0	0%	n/a	n/a
	1 Bedroom	0	0%	n/a	n/a
Phase 3 (Lot 2)	Accessible 1 Bedroom	1	8%	600	600
Buildings E1	2 Bedroom	6	50%	871	5,226
Danaingo = 1	3 Bedroom	5	42%	982	4,910
	Sub-Total	12	100%	-	10,736
	Studio	0	0%	n/a	n/a
•	1 Bedroom	0	0%	n/a	n/a
Phase 3 (Lot 2)	Accessible 1 Bedroom	0	0%	n/a	n/a
Building E2	2 Bedroom	0	0%	n/a	n/a
	3 Bedroom	4	100%	995	3,980
	Sub-Total	4	100%	-	3,980

rental rates and occupant income restrictions shall be in accordance with the City's Affordable Housing Strategy and guidelines for Low End Market Rental housing, according to the following schedule:

Table 2

Unit Type	Minimum Unit Sizes	Maximum Monthly Rent	Total Household Annual Income ^{1,2}
Bachelor	37 m2 (400 ft2)	\$850	\$34,000 or less
One bedroom	50 m2 (535 ft2)	\$950	\$38,000 or less
Two bedroom	80 m2 (860 ft2)	\$1,162	\$46,500 or less
Three bedroom	91 m2 (980 ft2)	\$1,437	\$57,500 or less

¹ Denotes 2013 amounts adopted by Council on March 11, 2013.

2. Registration of a legal agreement on Lot 2 to secure the dedication of ten (10) surface parking stalls to the north of Building F3 for exclusive use of townhouse residents in perpetuity, to the satisfaction of the City.

*Prior to Building Permit Issuance, the developer must complete the following requirement

- 1. Incorporation of accessibility measures in Building Permit (BP) plans as determined via the Rezoning and/or Development Permit processes.
- 2. Obtain a Building Permit (BP) for any construction hoarding. If construction hoarding is required to temporarily occupy a public street, the air space above a public street, or any part thereof, additional City approvals and associated fees may be required as part of the Building Permit. For additional information, contact the Building Approvals Division at 604-276-4285.

² Household income may be increased annually by the Consumer Price Index.

*Prior to Subdivision, the developer must complete the following requirement

1. Registration of a legal agreement on Lot 2 to secure the access to the 'bike pavilion' for the exclusive use of residents of Building E1 and Building E2 in perpetuity, to the satisfaction of the City.

Note:

* This requires a separate application.

Where the Director of Development deems appropriate, the preceding agreements are to be drawn not only as personal covenants of the property owner but also as covenants pursuant to Section 219 of the Land Title Act.

All agreements to be registered in the Land Title Office shall have priority over all such liens, charges and encumbrances as is considered advisable by the Director of Development. All agreements to be registered in the Land Title Office shall, unless the Director of Development determines otherwise, be fully registered in the Land Title Office prior to the issuance of the Development Permit.

Title Office prior to the issuance of the Development Permit.	
The preceding agreements shall provide security to the City in charges, letters of credit and withholding permits, as deemed and Development. All agreements shall be in a form and content s	necessary or advisable by the Director of
Signed	Date

ATTACHMENT 1







NOT FOR
CONSTRUCTION

Into Section & American Prince

Into Section & American

Into Section &

Sent No. 1 Stay
October & Stay
Octob



Development Application Data Sheet

Development Applications Department

DP 15-708397 Attachment 2

Address: 10780 and 10788 No 5 Road and 12733 Steveston Highway

Applicant: Townline Gardens Inc.

Owner: Townline Gardens Inc.

Planning Area(s): Shellmont Ironwood Sub-Area

Floor Area

Gross: 18,010 m² Floor Area Net: 15,345 m²

	Existing	Proposed
Site Area:	17, 088 m ²	17, 088 m ²
Land Uses:	Vacant	Residential apartment
OCP Designation:	Limited Mixed Use	No change
Zoning:	"Commercial Mixed Use (ZMU18) – The Gardens (Shellmont)"	No change
Number of Units:	180	180

	Bylaw Requirement	Proposed	Variance	
Floor Area Ratio:	1.43	1.41	none permitted	
Lot Coverage:	Max. 50%	25.0%	n/a	
Setback – Front Yard (west):	Min. 6.0 m	8.40 m (Building E1)	n/a	
Setback – Rear Yard (east):	Min. 6.0 m	11.60 m (Building E1)	n/a	
Setback – Side Yard (north):	Min. 6.0 m No projection into setback abutting ALR	6.10 m (Building E1) Projection of 1.80 m for unenclosed balconies	Variance required	
Setback – Side Yard (south):	Min. 3.0 m	7.60 m (Building E1)	n/a	
Height (m):	Max. 25.0 m 6 storeys	33.53 m 10storeys	Variance required	
Lot Size:	Min. 3,000 m ²	17, 088 m²	n/a	
Off-street Parking Spaces – Regular/Commercial:	424 residential No commercial	431 residential No commercial	n/a	
Off-street Parking Spaces – Accessible:	8	8	n/a	
Total off-street Spaces:	424	431	n/a	
Tandem Parking Spaces	50% for townhouses	48% for townhouses	n/a	
Amenity Space – Indoor:	Min. 70 m ²	Provided in Phase 1	n/a	



120-13575 Commerce Parkway Richmond, BC, Canada V6V 2L1 Main 604 276 8823

www.townline.ca

November 14, 2016

Dear Helen,

RE: Public Information Consultation Report

Due to the potential impact of the proposed Massey Bridge and Highway 99 improvements, Townline Gardens Inc. submitted a new Development Permit Application (DP-741981) to the City of Richmond, which further improves the overall design in line with the vision of 'The Gardens' Master Planned Community. In order to address any concerns the public may have, Townline held a public information session on September 13th, 2016. The purpose of this report is to provide a summary of this session and the data obtained. Basic information on the session:

- South Arm Community Centre 6:00 to 8:00 pm
- 600 invitations sent out
 - o see appendix A for map of notice area, appendix B for copy of letter
- 2 half page advertisements were put in the Richmond News on Wednesday, September 7 and Friday, September 9 (see appendix C)
- 43 attendees
- 7 feedback forms handed in during the session (see appendix D)
- 1 feedback form emailed to Townline directly after the session (see appendix D)

Public feedback received both verbally during the information session and on the feedback forms was generally positive and supportive. A copy of these feedback forms are provided at the end of this report (see appendix D). Verbal comments were received on:

- Appreciation of design of Phase 3
- Appreciation for removing density away from the highway towards the centre of the Gardens Master Planned Community
- Appreciation for the Townhome Design
- One attendee, currently residing at phase 1 of the Gardens, shared a concern regarding the
 existing and future traffic congestion on Steveston Hwy and No. 5 Road
- General support for the proposed new development including the ten-storey building and the townhouses.
- . No shadow concerns considering the very minor additional impact of shadowing on the park
- Numerous concerns regarding the George Massey Tunnel Replacement project were voiced
- Councillor Day indicated the very positive public consultation process which was undertaken
 by Townline for the original rezoning of the Gardens Master Planned Community. Councillor
 Day expressed concerns regarding the proposed building height of one of the buildings and
 how it might impact the views from the single family community to the West of the
 Gardens. Councillor Day expressed severe concerns regarding the George Massey Tunnel
 Replacement Project and indicated that it was very unfortunate for Townline that the
 Ministry of Transportation was needing to expropriate a portion of the Phase 3
 development

 Several comments were received from attendees who would like more information on purchasing one of the phase 3 homes.

Summary of responses to the questions in the feedback forms:

Question #1 – The Open House boards illustrate the views of the proposed development from five different points within the future park. Do you have any concerns about how the proposed additional height of one of the buildings would look and feel from inside the park?

 Response summary: No concerns were indicated by 7 respondents. One respondent commented: "The original plans were exciting this is not"

Question #2 – The proposed revisions will create increased shadowing on parks lands in winter time between the hours of 12 noon and 3 pm as identified in blue on the Shadow Studies Board. Do you have any concerns regarding the increased shadowing within the future park?

Response summary: No concerns were indicated by 7 respondents. Some of the comments
were "not a big difference" – "minor additional impact". One respondent indicated a concern

Question #3 – One of the proposed buildings will be higher than currently allowed in the zone for The Gardens. Based on the public views of the building from different locations in nearby areas, as shown in the Open House boards, do you have any concerns about this increase in building height?

Response summary: No concerns were indicated by 7 respondents. Some of the comments
were "No it's minor" – "No problem with increase"- "Increasing building height and density will
be trend in Richmond". One respondent indicated a concern.

Question #4 – As shown in the Open House Boards, the proposed townhouses would have tandem (front and back) parking for 21 of 23 units. Do you have any comments about parking arrangements?

Response summary: No concerns were indicated by 6 respondents. Some of the comments
were "Parking space enough should be ok" – "Parking should be fine"- "No I think it's reasonable
I live in one like that myself! Design is nice". Two respondents left the question blank.

Question #5 – Do you support the proposed new development including the ten-storey building and the townhouses?

Response summary: Support was indicated by 6 respondents. Some of the comments were
"Townline has done a great job on the project so far I am sure it will finish off nicely" – "One
respondent does not support the new development considering they live in existing Gardens
Phase 1" One respondent supports the townhomes but commented the 10 storey building is
high.

Kind Regards,

Stefan Slot

Development Manager - Townline

604-276-8823, ext 205

Appendix A: Map of notice area





120-13575 Commerce Parkway Richmond, BC, Canada V6V 2L1 Main 604 276 8823 Fax 604 270 0854

www.townline.ca

August 29, 2016

Dear Neighbor,

RE:

<u>Public Information Session</u> – Final Phase of 'The Gardens' Master Planned Community 10780, 10788 No. 5 Road and 12733 Steveston Highway

Earlier this year, Council approved the Townline Gardens Inc. Development Permit Application (DP-15-708397) for the final phase of 'The Gardens' Master Planned Community – former 'Fantasy Gardens', located on the corner of No. 5 Road and Steveston Highway.

Due to the potential impact of the proposed Massey Bridge and Highway 99 improvements, Townline Gardens Inc. has submitted a new Development Permit Application (DP-741981) to the City of Richmond, which further improves the overall design in line with the vision of 'The Gardens' Master Planned Community.

'The Gardens' Master Planned Community is located on the corner of Steveston Hwy and No. 5 Road.

Final Phase Area

Security Matter

Townline is cordially inviting you to a public information session to present the proposed design and seeks your feedback.

Where: South Arm Community Centre

8880 Williams Rd, Richmond

When: September 13, 2016

Time: 6:00 – 8:00 pm

South Arm Community Centre September 13, 2016 6:00-8:00pm Williams Rd

Willian



Please note that this is not a City of Richmond event however there will be a city planner present at the information session to answer general zoning and city process related questions.

For questions in advance of the public information session, please contact: Stefan Slot
Development Manager - Townline
604-276-8823, ext 205

ARTS in the City

Prepared by the Bichmand Ads Coalition

Sept. 8 - 10

Galeway (ficality (6500
Galeon Rose) presents Boe-

ing Bueing Scott, 8-10 in Captonase with English and I raditional Chinese surfil es.

■ Sept. 9 China's newest composing prodicy and winner of the first season of "Sing My Song ' Heavy Hus will the at the River Fool: Show Thereine (8811 River Read) on Sont. 9. Known for his crystal clear heating voice and vocal

technique, time inherited his musical talent from both parents who are also famous singers. Tickets available at Tickelmaster.

M Sept. 10

Many know Amy Wu as a familias Hong Kong Firm and stage artist, but she is also a famous opera singer who will be performing Sopt. 10 at the River Rick Show Thealro, Wulsechived the "Women of Distinction Award " issued by the bising Kong Woman Development Association Limited, Since 1990, her CO and audio visual products in

Hong Kong has accumulated sairs over 10 patinum. For lickets, call 504-517-8750.

Sept. 11

The Charm of Poetry on Sept. 11 at the River Rock Casino Resort is Vancouver's first neglarming arts show in which Charese poetry is the main theme. The show features many classic and modern packy related to Mid-Automo and the mean. Through the use of music, dance and other forms of art. the show stoves to portray the open's theme as well as bringing astronding visuals to the audience. History sale at Ticketmaster.

A Very Frozen Musical is a trade showed Galeway Theatre featuring a trice-character cast of the Ico Queen, the fee Princess, and their frastle friend. Join them in the relating of this classic story as you sing a long with them to all your favourile songs. Klos will get a chance to interact with the princesses during the show. After the show, every child VIP liesel will meet with the princess for a photo opportunity and ment and greet. This show is based on the classic fairy tale. The

Snow Quicen written by Hans Christian Anderson and has no affiliation with Disney.

M Sept. 12 At the Stars and Foll Moons and Lanton Making event at the City Centre Community Centre (5900) Minaru Boulevard) create a will tw woven star or moon or a unique lantern marle from Itical green waste, salvaged and recycled materials to two used in the procession on the night of the Hawest Full Moon. Calabration. This free, drop-in award rans from 5:30 - 8:30 p.m. and is open to all ages.

With six miona daystrads in 2004 for the first single. Alice Love Rice, the Yang Chen Gang tirings ils musi cal saylings to the River Rock Show Theatre on Sept. 13. The song was not only translatest and sung in more than 10 different languages, it has also been covered by popular artists, most outably HK Pop dud Twins in 2012. Tickets available at Ticketmastic.

Sept. 15

If world-famous Indian ghazal singer Jagjit Singh were to share a bookah with Not Young, the result would be indo-Folk Music. That's what to expect when Ranj Sligh externis Sept. 16 at the Chinese Bunkhraps: at Britannia Horitage Shipyard (5190 Westwater Drive) A presentation of the Slevester Falk Guild, the overt starts. at 7:30 p.m. For more, visit anlina slavestonfolk net



a curinary journey in A Paste of Compile. Photo authorities

Sept. 15-17 Salaway Theatre presents A Taste of Empire in Cardonese with English and Singhified Chinese surfices Written and directed by Jovanni Sy: Translated and performed by Derek Chap it poses the question "We are what we eat. But where does it come from? How does it aux here? is a wacky and fun outnary boot leddig to noteraloxa demination and the conquest for our appeliles. Everything. we eat tells a story. This show is not suitable for children under 12. Tickets: 255, at tukels salewesthealre.com

M Sept. 16 Celebrate the Mid-Mood Festival at Brighouse Library (7700 Micoru Gate) from 5 5:30 p.m. in the Kowk-Chu Lee Living Rosern and 7 - 8:30 p.m. - In the Performance Hall. The event, presented in Mandarin, features pactry. reusic and clance event in celebration of the Mid-Mison Fest val

Public Information Session Townline is cordially inviting you and seeks your feedback.

Earlier this year, Council approved the Townline Gardens Inc. Development Permit Application (DP-15-708397) for the final phase of 'The Gardens' Master Planned Community - former 'Fantasy Gardens', located on the corner of No. 5 Road and Steveston Highway.

Due to the potential impact of the proposed Massey Bridge and Highway 99 improvements, Townline Gardens Inc. has submitted a new

Development Permit Application (DP-741981) to the City of Richmond, which further Improves the overall design in line with the vision of 'The Gardens' Master Planned Community.

'The Gardens' Master Planned Community is located on the corner of Steveston Hwy and No. 5 Road.

Townline is cordially inviting you to a public information session to present the proposed design and seeks your feedback.

Where:

South Arm

Community Centre 8880 Williams Rd.

Richmond

When:

September 13, 2016

Time:

6:00 - 8:00 pm

Please note that this is not a City of Richmond event however there will be a city planner present at the information session to answer general zoning and city process related questions.

For questions in advance of public information session, please contact: Stefan Slot

> Development Manager - Townline 604-276-8823, ext 205





STEVESTON GIRL SURVIVES 65 YEARS OF MARRIAGE!



Having somehow survived not just her childhood years in Hecla, Manitoba, but her leen years in Steveston, UC, Elin (nes Sigurgeirson) Ross is proud to armounce the 65th Armiversary (Sept 7) of her marriage to Raymond Ross, originally of Revelstoka, BC. Currently living to Nantimo, BC, they are, as ever, still madily in love.



CONGRATULATIONS mom and dad: well done!

Love, your family: Eric & Mandy & Lauren & Kimmy & Hannah & Trevor and Ian & Anne-Lise.

VoiceSon Vocabulary

The great nut divide

How the words hazelnut, walnut grew



As I watch politics get a strangichold on civil lization and flip the world trapsy-turvy. I like to imagine how match simpler too present — the new — was far someone living in the first milleneium.

A thousand years ago, when not obsessing about deay dangers, as Anglo-Sexon with a bortica burd bent might have thought about Britain as the bazel-mit north.

He might also have been aware that somewhere far to the south was the fand of the foreign nut.

The idea of associating consolves with what grows amound us to appealing and series made construction the planet Earth than identifying with a political party or figureheas. Latin and the Germanic

Latin and the Germania langues had words for mail that ultimately so back to the same Plate-Indo-European mat, "leteu."

"Nux" was what the encion Romans called in The Germanic tribes, tauth as the Anglo Sax-ous, know it as "familia." The hazefout is the food

Tite hazelout is the four of the bazel tree, and the Old English word for it was "haselbooto."

When the ancient Romers spoke of "nux" ("noce" in modern trafan) tray were referring to the webut, which then grew primarily in southern Europo and Asia.

They dismissed the hazelout as the little out, "nuccola" ("naccola" in madesa tiatian).

Although the Romains, who established camps in meshern Europa, are likely to have brought walnuts with them, the walnut free is not recurded as growing in Britain belone too 15th.

A thousand or so years

ogo, an Anglo-Saxon Who saw a cot imported from the sexth identified it as a "wallmuta" — toreign out — by prefering the Old

English "wes"h," foreign, to "hnuty" The walnut steyed she foreign nut in crany other northern Europe languag

northern Ewope languag es: "Walnuss" in German, "walnoot" in Dulch, "valnoot" in Norwegian, and so so soit,

At the time the Germanic Angle-Seasons invaded Cates in the 4th century, the leand was already inhabited by people known as the Cells.

Nonethriless, to the conquering Anglo-Saxons the Cell was deemed a "Weath," a foreigner, and "exact" is the word at the basis of the place names Wates and Cosswall.

Wates and Costwall, it's also to origin of Walloos (the people of southern Belgium and their dielect) and the tentity names Wallace and Wateh.

Eventually, the English used the adjective Weish to convey the sense of infesior or substitute; a Weish paral was a take pearly Weish rathiff, or rarolof has eathing to do with rabbit—If refers to a dish of bested bread covered with a melted cheese space; a Weish creaks was a busing and a Weishmen's hug was an dish.

Also the word out slid down into the derogatory. In the 19th contury, and become equated with heard, wading to such phrases as to be off your

By the early 20th century, nut was used to describe someone who was recessirie, a sensymble.

In 2016, nut found a prime candidate far its derisive meaning in a certain political preson making headlines past over the bisder.

I fervently hope this particular and will fall on inferfile ground and not end up defining half o confinent.

Sabine Elicinals a willer

Sahine Eighe Is a write and an instantan (Members Shaw.ca/SEiche)



Public Information Session Townline is cordially inviting you and seeks your feedback.

Earlier this year, Council approved the Townline Gardens Inc.
Development Permit Application (DP-15-708397) for the final phase of 'The Gardens' Master Planned Community – former 'Fantasy Gardens', located on the corner of No. 5 Road and Steveston Highway.

Due to the potential impact of the proposed Massey Bridge and Highway 99 improvements, Townline Gardens Inc. has submitted a new

Development Permit Application (DP-741981) to the City of Richmond, which further improves the overall design in line with the vision of 'The Gardens' Master Planned Community.

'The Gardens' Master Planned Community is located on the corner of Steveston Hwy and No. 5 Road.

Townline is cordially inviting you to a public information session to present the proposed design and seeks your feedback.

Where: South Arm

Community Centre 8880 Williams Rd.

Richmond

When: September 13, 2016

Time: 6:00 - 8:00 pm

South Arm Community Centre
September 13, 2015
S.O.B.ODE OF WHITE OF THE PROPERTY OF THE PROPER

The Sanders Warter Flarency Corrain certy

Please note that this is not a City of Richmond event however there will be a city planner present at the information session to answer general zoning and city process related questions.

For questions in advance of public information session, please contact: Stefan Slot

> Development Manager - Townline 604-276-8823, ext 205



TOWNLINE

The Gardens Phase 3: Public Open House, September 13, 2016

Feedback Form

will be shared v	with the City of Richmond.
Question #1 – T	The Open House boards illustrate the views of the proposed development from five
different points	within the future park. Do you have any concerns about how the proposed additional
height of one o	f the buildings would look and feel from inside the park?
1. 0%	who she have the transit
O Pr	and of of alest offer
Ru I	
unig	exconvience.
Question #2 $\frac{ }{ }$ T	he proposed revisions will create increased shadowing on parks lands in winter time
between the ho	ours of 12 noon and 3 pm as identified in blue on the Shadow Studies Board. Do you
have any conce	rns regarding the increased shadowing within the future park?
1/1	The lon distance in water travel
7000	THE DUG SUPPLIES CONTRACTOR OF THE SUPPLIES CONT
11 1	Majaro Adir Maine
70	
	V
	One of the proposed buildings will be higher than currently allowed in the zone for The
1	on the public views of the building from different locations in nearby areas, as shown
in the Open Hou	use boards, do you have any concerns about this increase in building height?
Abo	NO PARLET SIA OR.
1	
-	

Question #4 – As shown in the Open House Boards, the proposed townhouses would have tandem (front and back) parking for 21 of 23 units. Do you have any comments about parking arrangement	د2
front and back) parking for 21 of 23 units. Do you have any comments about parking arrangement farking appare engl S/R oK	_
Question #5 – Do you support the proposed new development including the ten-storey building an	— d
the townhouses?	
405	
	_
	—
Please provide other comments that you would like to share.	
I like to see more higher apartment	-
	<u>-</u> -
	_



Feedback Form

Townline thanks you for coming. Please review our presentation materials before you complete this form. You are welcome to approach our staff with any questions. All comments are anonymous and will be shared with the City of Richmond.

Question #1 – The Open House boards illustrate the views of the proposed development from five different points within the future park. Do you have any concerns about how the proposed additional height of one of the buildings would look and feel from inside the park?

NO CONCERNS LOOKS FINE

Question #2 – The proposed revisions will create increased shadowing on parks lands in winter time between the hours of 12 noon and 3 pm as identified in blue on the Shadow Studies Board. Do you have any concerns regarding the increased shadowing within the future park?

NO CONCERNS	As	WINTER	TIME	Noi	
OUTSIDE MUCH	. WILL	MORE	LIGHTS	BE	PUT IN?
					-

Question #3 – One of the proposed buildings will be higher than currently allowed in the zone for The Gardens. Based on the public views of the building from different locations in nearby areas, as shown in the Open House boards, do you have any concerns about this increase in building height?

NO	LONCERNS		

-	#4 – As shown in th d back) parking for 2	•	-				
•	PARKING		_			-	
							-
the town	#5 – Do you suppor		new deve	elopment inc	luding the to		
		-				 -	
	· · · · · · · · · · · · · · · · · · ·						
•	rovide other comme	_					
	20						
-							
							



Feedback Form

Question #1 – The Open House boards illustrate the views of the proposed development from five
different points within the future park. Do you have any concerns about how the proposed additional
height of one of the buildings would look and feel from inside the park?
NO. 7 THNE IT LOOKS GODS, AND WON'T RE
VERM NOTICEARUS FOR MOST PEDPLE.
,
Question #2 – The proposed revisions will create increased shadowing on parks lands in winter time between the hours of 12 noon and 3 pm as identified in blue on the Shadow Studies Board. Do you
have any concerns regarding the increased shadowing within the future park?
•
NO. I THAK IT IS A MAKER ADDI'L IMPACT
Question #3 – One of the proposed buildings will be higher than currently allowed in the zone for The Gardens. Based on the public views of the building from different locations in nearby areas, as shown
in the Open House boards, do you have any concerns about this increase in building height?
NO. IT IS MUDE

Question #4 - As	shown in the Ope	en House Boards	the proposed t	townhouses would	l have tandem
(front and back) p	arking for 21 of 2	!3 units. Do you	have any comn	nents about parkin	ig arrangements?
ND. 77	+WK 17	15 PEAR	ONABLE	, I LIVE	WORE
LILE 71	AT Muc	>elt! be	CIEN 15	NICE NICE	
Question #5 - Do	you curport the	nranasad naw d	walanmant inc	luding the ten-sto	rov building and
the townhouses?	you support the	proposed new di	evelopment inc	iduing the ten-stor	ey bullullig and
				· ~ A	
162, 10	LNINE H	AS DONE	A the	AT JOS	500
THE P	2005CT SC) FA+ I	AM SIG	IT WILL	FNISH
YES, 70 THE PO	は シング	ELUG			
Please provide ot	har comments th	at you would like	to charo		
riease provide of	nei comments th	at you would like	e to share.		
ALL	10/5 til	10> hads	COMP ~ ?	4 MEET	14 j
ALL GOT'S	GET ON	WITH IT.			
					
		·			



Feedback Form

					with the	differe
Question #2 – The posterior have any concerns in white with the concerns of th	of 12 noon ar regarding the	nd 3 pm as identi	fied in blue on t wing within the	the Shadow Stu future park?	udies Board.	
Question #3 – One o	of the propos	ed buildings will	he higher than	currently allow	and in the zon	ne for The
Gardens. Based on in the Open House I	the public vie boards, do yo	ews of the building	ng from differer erns about this i	nt locations in r increase in buil	nearby areas, Iding height?	as shown

Question #4 – As shown in the Open House Boards, the proposed townhouses would have tandem (front and back) parking for 21 of 23 units. Do you have any comments about parking arrangements?
Maybe, depends on the price.
· · · · · · · · · · · · · · · · · · ·
Question #5 – Do you support the proposed new development including the ten-storey building and the townhouses?
No, as we are covered by those buildings
Please provide other comments that you would like to share.
pattern change as the current Massey France is insufficient for proper traffic.



Feedback Form

•	•			ne proposed deve	lopment from five le proposed additiona
height of one	of the building	gs would look and	feel from inside		A 11
will	have		· view	of the 1	Park.
between the	hours of 12 no	on and 3 pm as ide	entified in blue o	on the Shadow Stu	lands in winter time dies Board. Do you
have any con	cerns regarding	g the increased sha	adowing within	the future park?	
MO.					
-			_	-	ed in the zone for The
	•		-		earby areas, as shown
in the Open F	louse boards, c	o you nave any co	1)	is increase in build	ing neight?
NQ.	Build	4 town	houses	closer.	to the
hy)	deff.	sale sers	las H.	et arell) le

Question #4 – As shown in the Open House Boards, the proposed townhouses would have tandem
(front and back) parking for 21 of 23 units. Do you have any comments about parking arrangements?
NO Tanden farkje is quite ammin.
Question #5 – Do you support the proposed new development including the ten-storey building and
the townhouses?
V
1es
Please provide other comments that you would like to share.
The development shall have an exit
into, stevenstan Hurg, to alleviate
TEALANT (
C C C C C C C C C C C C C C C C C C C

TOWNLINE

The Gardens Phase 3: Public Open House, September 13, 2016

Feedback Form

Question #1 – The Open House boards illustrate the views of the proposed development from five different points within the future park. Do you have any concerns about how the proposed additional
height of one of the buildings would look and feel from inside the park?
Question #2 – The proposed revisions will create increased shadowing on parks lands in winter time between the hours of 12 noon and 3 pm as identified in blue on the Shadow Studies Board. Do you have any concerns regarding the increased shadowing within the future park?
Question #3 – One of the proposed buildings will be higher than currently allowed in the zone for The Gardens. Based on the public views of the building from different locations in nearby areas, as shown in the Open House boards, do you have any concerns about this increase in building height?
No problem with increase by 23 units.

Question #4 – As shown in the Open House Boards, the proposed townhouses would have tandem
(front and back) parking for 21 of 23 units. Do you have any comments about parking arrangements?
Question #5 – Do you support the proposed new development including the ten-storey building and the townhouses?
(es
Please provide other comments that you would like to share.

TOWNLINE

The Gardens Phase 3: Public Open House, September 13, 2016

Feedback Form

Question #1 – The Open House boards illustrate the views of the proposed development from five
different points within the future park. Do you have any concerns about how the proposed additional
height of one of the buildings would look and feel from inside the park?
the original plane will exiling.
this lie not!
Question #2 – The proposed revisions will create increased shadowing on parks lands in winter time
between the hours of 12 noon and 3 pm as identified in blue on the Shadow Studies Board. Do you
have any concerns regarding the increased shadowing within the future park?
again gardens are not what we
had discussed a plain to walk, strill
in the evening or dall for teresula +
community. Minib- lety work!
<u> </u>
Question #3 – One of the proposed buildings will be higher than currently allowed in the zone for The
Gardens. Based on the public views of the building from different locations in nearby areas, as shown
in the Open House boards, do you have any concerns about this increase in building height?
the open house bounds, we you have any concerns about any mercuse in sumany neight.
Countin had an input meeting
years ago when asked city for original
Spirmet. The neighbours told it perfect
Tolean we wanted only 4 floors, but settle
for 6. Bow your request more, NO:
I same reasons closed not fit with.
neighburhard, too buffine have infection
or man existant lig laws

Question #4 – As shown in the Open House Boards, the proposed townhouses would have tandem (front and back) parking for 21 of 23 units. Do you have any comments about parking arrangements?
Question #5 – Do you support the proposed new development including the ten-storey building and the townhouses?
town houses fine.
10 stry building for high
Tocking view for homeowners on
Seabursk!
Please provide other comments that you would like to share.



Feedback Form

No:								
	·							
,								
	and the same							
Question #2 — Th								
nave any concern	s regarding the i	ncreased sn	adowing	within the fi	iture park	 1 1 1 1 1 1 1 1 1 1 1 1 1 1 1 1 1 1 1		
	IMMATERIA		adowing	within the ti	iture park			
	Color transfer or a transfer or a second		adowing	within the f	iture park			
	Color transfer or a transfer or a second		adowing	Within the t	iture park			
	IMMATERIA	τ.						
and the second	IMMATERIA	τ.				•		
and the second	IMMATERIA	τ.				•		
NO, IT'S	IMMATERIA	τ.						for The
№0, IT's	IMMATERIA	て、 d buildings v	will be hig	ther than cu	rrently all	owed in	the zone	
and the second	e of the propose	d buildings w	will be hig	ther than cu	rrently allo	owed in	n the zone by areas, a	
√0, IT's Question #3 – On Gardens. Based o	e of the propose on the public view e boards, do you	d buildings was of the buildings of the	will be hig ilding from oncerns al	ther than cu	rrently allo ocations in	owed ir n nearb uilding	n the zone by areas, a	s shown

(Iront and back) parking to	or 21 of 23 units. Do you have any comments about parking arrangements
№ .	
Question #5 – Do you sup	port the proposed new development including the ten-storey building and
the townhouses?	
VI.	and the result of the control of the
yes.	
	The state of the s
70 ₁	
Please provide other com	ments that you would like to share.
188 () () () () () () () () () (and the control of th
	Commence of the Commence of th
	Committee of the Commit
P. C.	and the second of the second o
	ty the state of th
Company of the contrast	
10 mg - 10 mg	tangga kanangan di saga magangan kanangan kanangan kanangan kanangan kanangan kanangan kanangan kanangan kanan Kanangan kanangan ka
	the control of the second of t

Excerpt from the Minutes from The Design Panel Meeting

Wednesday, October 19, 2016 – 4:00 p.m. Rm. M.1.003 Richmond City Hall

3. DP 16-741981 – SECOND APPLICATION FOR THIRD PHASE MIXED USE DEVELOPMENT COMPRISED OF 10-STOREY AND 3-STOREY RESIDENTIAL BUILDINGS (168 MARKET UNITS & 12 LOW END MARKET RENTAL UNITS)

APPLICANT:

Townline Gardens Inc.

PROPERTY LOCATION:

10780 and 10788 No. 5 Road and 12733 Steveston Highway

Applicant's Presentation

Stephen Slot, Development Manager, Townline, Architect Joseph Lau, ZGF Cotter Architects, and Landscape Architect Jennifer Stamp, Durante Kreuk Ltd., presented the project and answered queries from the Panel on behalf of the applicant.

Panel Discussion

Comments from the Panel were as follows:

- the north façade of the project is not as successful at reading like a miniature cityscape as viewed from the park; buildings look disjointed and some building elements appear pasted on;
 - As noted at panel, the model was damaged during transportation. Due to the "frame" not being on the model when it was presented, we believe that this de-emphasized the miniature cityscape concept of our design. The panel did note that the concept was clear on the renderings and other presentation material. Also in response to panel comments, we have lifted the northwest frame up one level to create a clearer read on the north volume and eliminated the 'tacked-on' feel of the expression.
- lower portions of the proposed ten-storey building appear tall; many floors look the same; the building massing appears more prominent when viewed from the park;

We have taken steps to break up the façade on the courtyard side on Building E1. We have set up a more gradual/progressive shift in form and texture on this façade that we believe has broken up the mass and improved the

proportions of the building. By adding the 'zig-zag' balconies from level 8 to levels 6 and 7, there is a cleaner read in the shift of the massing as it runs up the building. Both the "base" of the building and the transition to the upper, recessed tier is also more clearly read.

• consider a more continuous design for the lower portions of the ten-storey building; carefully designed townhouse buildings work but the design of the ten-storey building is not as successful;

As noted, we have made changes to the façade to improve on the continuity and clarity of our design.

consider a larger setback at the 4th or 5th level of the ten-storey building; the low datum line and multiple storeys above it makes the ten-storey building appear heavy;

As noted, the introduction of the level 8 expression onto level 6 and 7 has made the read of the lower base levels read more clearly. The brick frame of the will be lifted on the north and west corners to visually bring up the datum.

- appreciate the overall scheme for the proposed development; "neighbourly" moves, e.g. creating interesting corners, introducing setbacks to the buildings behind the guardrails, and introducing bandings reduce the massing of the tenstorey building;
- the cluster of three 3-storey townhouse buildings are an improvement over the original proposal for a 4-storey apartment building;
- concerned about thermal bridging; thermal breaks for projections are difficult and expensive; concrete projections and fins act like "radiators";
- increasing the height of the building from eight to ten-storeys is not a concern; however, diminishing the height and massing of the additional upper floors is challenging; the applicant's approach to lighten the two uppermost floors appears more successful in the renderings than in the model; consider alternate ways to lighten the two uppermost floors, e.g. changing the proposed window specifications and wall systems; also consider design development and change materials for the wood soffit to visually reduce the apparent height of the tenstorey building;

The wood soffit of the roof overhang has been deleted to eliminate the cornice/cap effect as noted by panel. The transition up to the uppermost tier is more gradual as noted above.

 appreciate the proposed roof terraces in townhouse building "F2"; consider introducing skylights or glazing at the stairs to introduce natural lighting inside the townhouse units;

Glazing into the stair well has been added to the stair pop up to introduce natural light into the stairwell.

• nice project; provides beautiful views of the park to the north;

- the project is on the right track from a sustainability perspective;
- proposed window design of buildings create an opportunity for good views to the park; however, it is also a thermal comfort concern; applicant needs to address this issue;
- extensive use of spandrel glass is also a concern from a thermal performance sustainability perspective;

All spandrel panel is backed by an insulated drywall, back-up wall. While the exterior of the building reads as large field of window wall, from the interior, the wall reads more like punched openings. An energy model was already performed for Building E2. Due to the insulated, drywall backup wall being implemented on the window wall system, we are actually surpassing the required performance values. The same exercise will be performed for Building E1.

• the project's target of four energy points with residential heat pumps may not be achievable;

This is a target only. The LEED certification is not being pursued.

 use of LED lighting and low-flow fixtures will enable the project to gain more energy points;

All common area lights will be LED and all fixtures will be low-flow.

appreciate the applicant doing enhanced commissioning for energy credits; applicant needs to engage the commissioning agent as soon as possible; also appreciate the applicant doing measurement and verification to gain energy credits; not normally done in projects due to the additional costs involved;

The panelist was reading from an older DP submission. We are not pursuing points for either enhanced commissioning or verified measurements for this application as we currently have enough to satisfy the requirements.

 proposed use of compact fluorescent lighting is outdated and not currently considered a sustainable energy strategy; consider instead using LED lighting which is a more recent approach;

All common area lighting will be LED

- appreciate the affordable units will include universal design features; applicant needs to include detailed unit lay-outs in future presentations of the project;
 Boards with larger scale unit layouts were available at panel but were not viewed.
- consider replacing swing doors in bathrooms of apartment and townhouse units with sliding doors (i.e., barn door type or pocket doors) to enhance accessibility and provide more floor space;

Where possible, sliding doors will be implemented.

agree with the comment that the proposed townhouse buildings are an improvement over the previous proposal;

- consider design development to the two uppermost floors of the ten-storey building as they currently appear "placed on";
 As noted above.
- appreciate the height of buildings stepping down towards the highway;
- reconsider the reveal at the corner of building "E2" and consider a continuous treatment to read more as a façade that wraps instead of having a notch at the corner;

The break in the roof is to follow the inside corner condition below. The cut corner of the roof will be maintained to mimic the massing below it. This also helps to break up the massiveness of the roof plane as viewed from the street level.

townhouse residents should have access to the green roof to get views to the park;

The space above the bike pavilion has been made accessible to the Building F3 townhome units, providing residents with additional outdoor space. The green roof material has been replaced with artificial turf to enhance its usability for residents and raised planters provide a space for gardening for the residents.

- the proposed development is an improvement over the previous proposal;
- proposed increase in the height of building "E1" is not a concern; views of buildings from the park works well and gives the park a feeling of enclosure;
- appreciate the proposed cluster of townhouse buildings; hope that the future development of the park will achieve its fullest potential and commensurate with the quality of development facing the park;
- appreciate the wider walkway in the pedestrian mews;
- consider design development to the north end of the pedestrian mews to enhance the sense of openness from and to the park; look at the proposed structures and planting at the north end of the mews;

The feature trellis at the north end of the mews will be designed as a tall, open cantilevered structure as demonstrated in Section G on sheet L-2.1. This structure will mark the plaza as the focal point of the mews and establish a strong visual connection with the public park to the north and the urban village to the south. The cantilevered design minimizes the number of posts at the ground plane allowing for various site furnishing opportunities, while the angled roof structure opens to the north and south further enhancing visual connectivity and openness through the structure.

• consider introducing interesting paving materials for the internal roads in the cluster of townhouse buildings; look at precedence in the Olympic Village;

Concrete banding has been introduced in the internal roads in the cluster of townhome buildings to break up the asphalt.

- planting plan symbols in the plans provided by the applicant are hard to read;
 Planting Plans on sheets L1.1 1.3 are at 1/8" scale. Tree fills have been turned off to improve the readability of the plant symbols.
- support the project and look forward to the City developing the park to match the quality of the proposed development;
- in relation to a previous comment, consider shifting up the brick frame on the south corner in building "E1" so the setback will be above it; will raise up the outlines of the ten-storey buildings when viewed from the park; and
- agree with the comment that residents of the proposed cluster of townhouse buildings should have access to the extensive green roof over the bicycle pavilion to access views to the park.

Townhouse F3 will have access to the roof above the bike pavilion in lieu of having access to the park views to the north. The extensive green roof will be replaced with artificial turf to enhance usability. Raised planters will be placed to allow for gardening opportunities for residents.

Panel Decision

It was moved and seconded

That DP 16-741981 be supported to move forward to the Development Permit Panel subject to the applicant giving consideration to the comments of the Advisory Design Panel.

CARRIED



Development Permit

No. DP 16-741981

To the Holder:

TOWNLINE GARDENS INC.

Property Address:

10780 NO. 5 ROAD, 10788 NO. 5 ROAD AND

12733 STEVESTON HIGHWAY

Address:

C/O JOSEPH LAU, ZGF COTTER ARCHITECTS

901 - 838 WEST HASTINGS STREET

VANCOUVER, BC V6C 0A6

- 1. This Development Permit is issued subject to compliance with all of the Bylaws of the City applicable thereto, except as specifically varied or supplemented by this Permit.
- 2. This Development Permit applies to and only to those lands shown cross-hatched on the attached Schedule "A" and any and all buildings, structures and other development thereon.
- 3. The "Richmond Zoning Bylaw 8500" is hereby varied to:
 - (a) For the most westerly building (Building E1), increase the maximum height over a parkade structure from six (6) storeys and 25.0 m, to ten (10) storeys and 33.6 m; and
 - (b) For the most westerly building (Building E1), increase the allowable projection of unenclosed balconies into a side yard setback abutting the Agricultural Land Reserve, from a maximum of 0.9 m to 1.8 m.
- 4. Subject to Section 692 of the Local Government Act, R.S.B.C.: buildings and structures; off-street parking and loading facilities; roads and parking areas; and landscaping and screening shall be constructed generally in accordance with Plans 1 to 28 attached hereto.
- 5. Sanitary sewers, water, drainage, highways, street lighting, underground wiring, and sidewalks, shall be provided as required.
- 6. If the Holder does not commence the construction permitted by this Permit within 24 months of the date of this Permit, this Permit shall lapse and the security shall be returned in full.
- 7. The land described herein shall be developed generally in accordance with the terms and conditions and provisions of this Permit and any plans and specifications attached to this Permit which shall form a part hereof.

This Permit is not a Building Permit.

Development Permit No. DP 16-741981

To the Holder:

TOWNLINE GARDENS INC.

Property Address:

10780 NO. 5 ROAD, 10788 NO. 5 ROAD AND

12733 STEVESTON HIGHWAY

Address:

C/O JOSEPH LAU, ZGF COTTER ARCHITECTS

901 - 838 WEST HASTINGS STREET

VANCOUVER, BC V6C 0A6

AUTHORIZING RESOLUTION NO. DAY OF

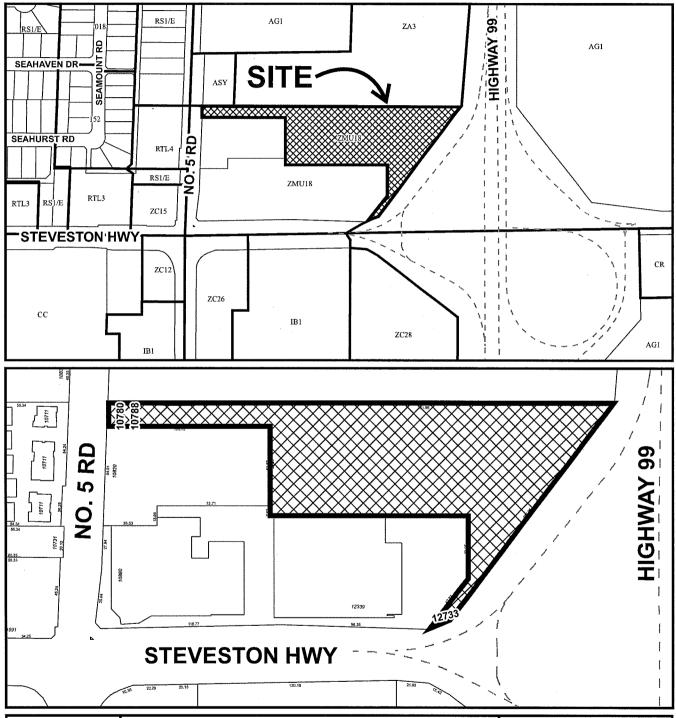
ISSUED BY THE COUNCIL THE

DELIVERED THIS

DAY OF

MAYOR





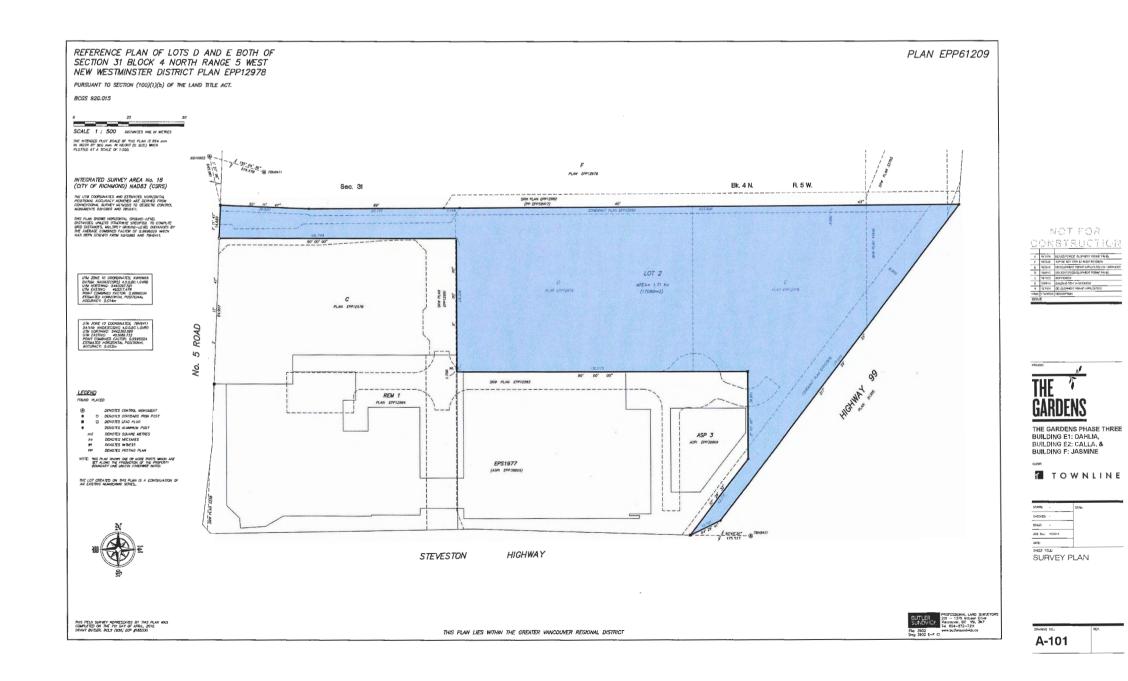


DP 16-741981 SCHEDULE "A"

Original Date: 09/19/16

Revision Date:

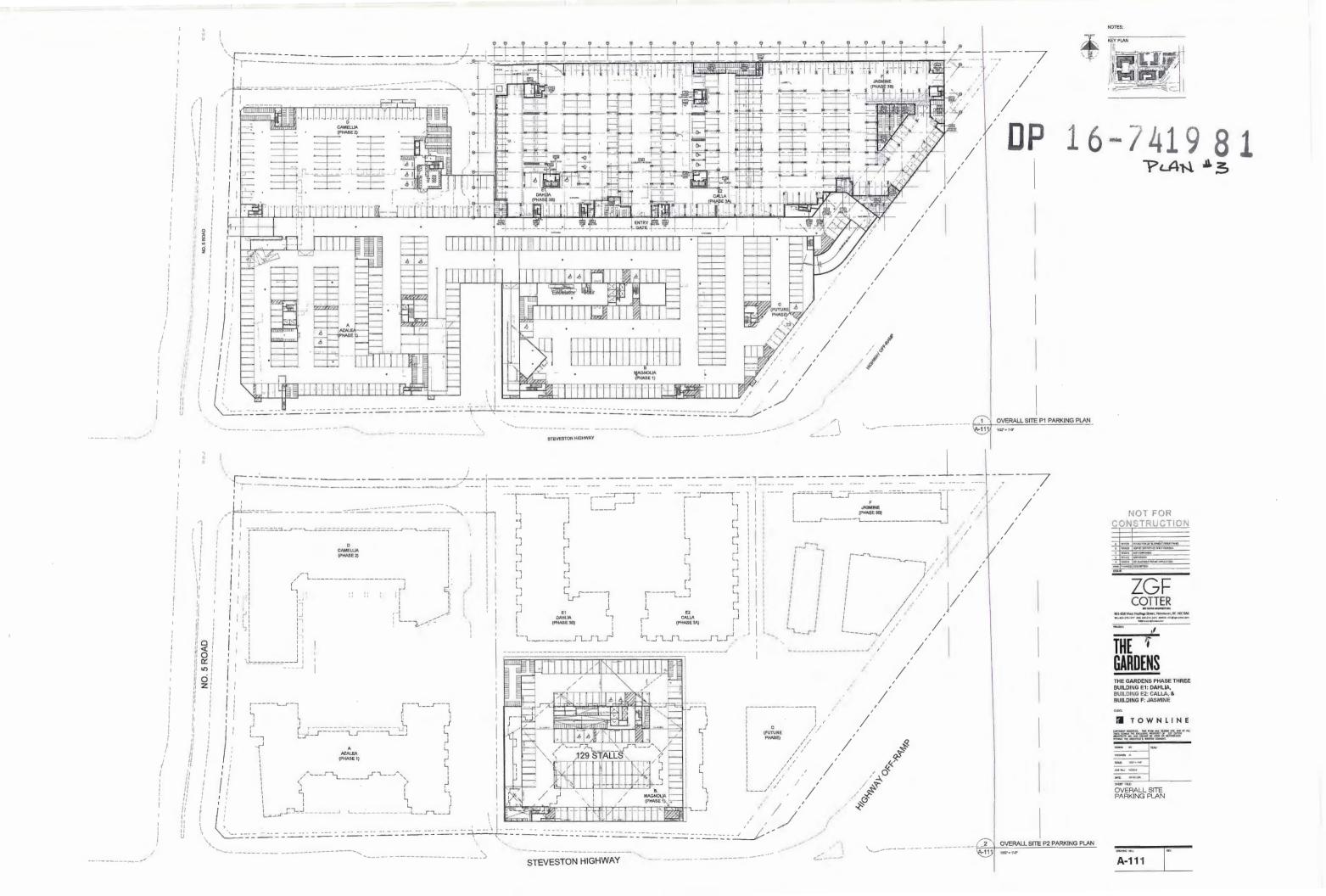
Note: Dimensions are in METRES

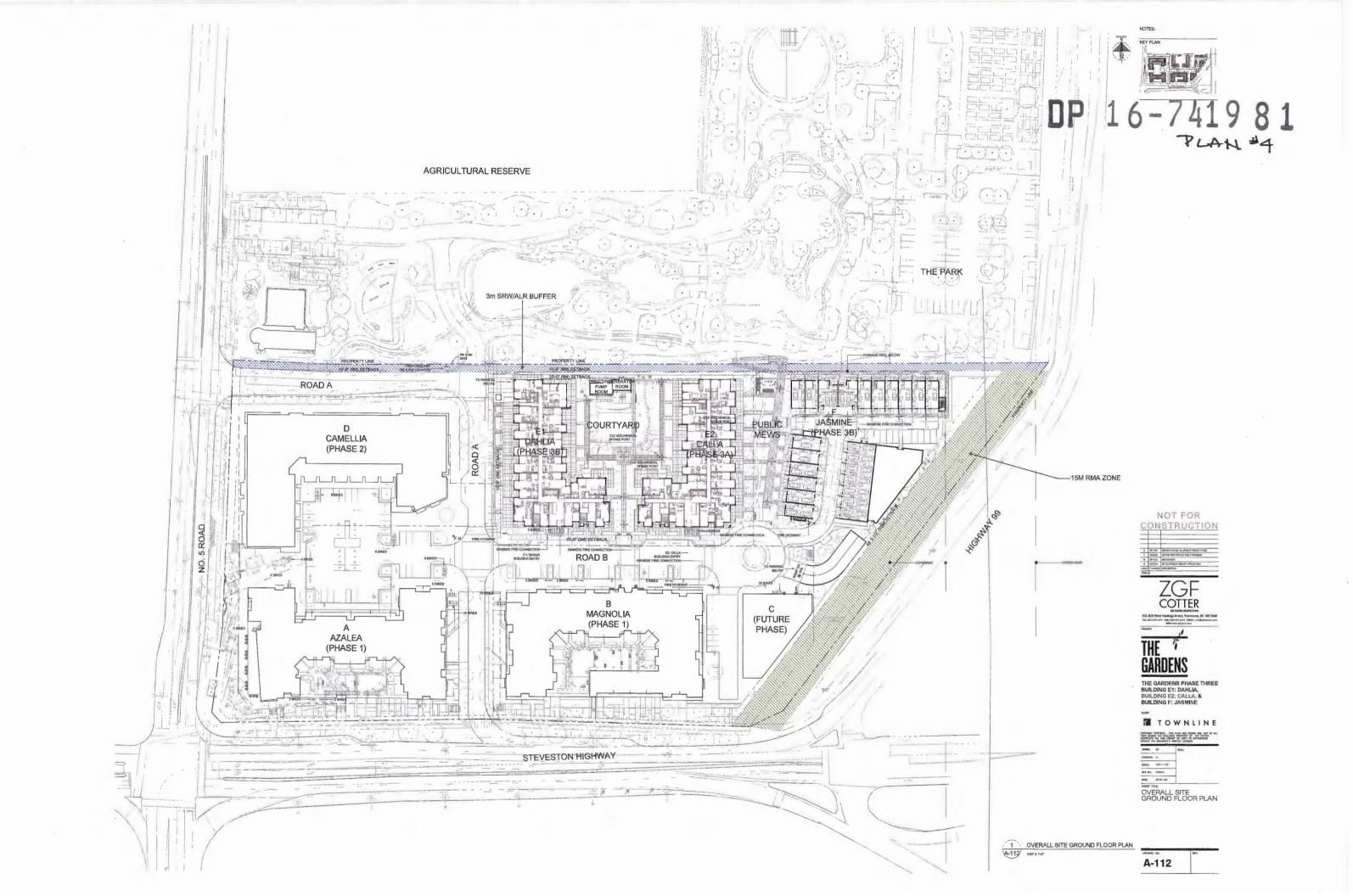


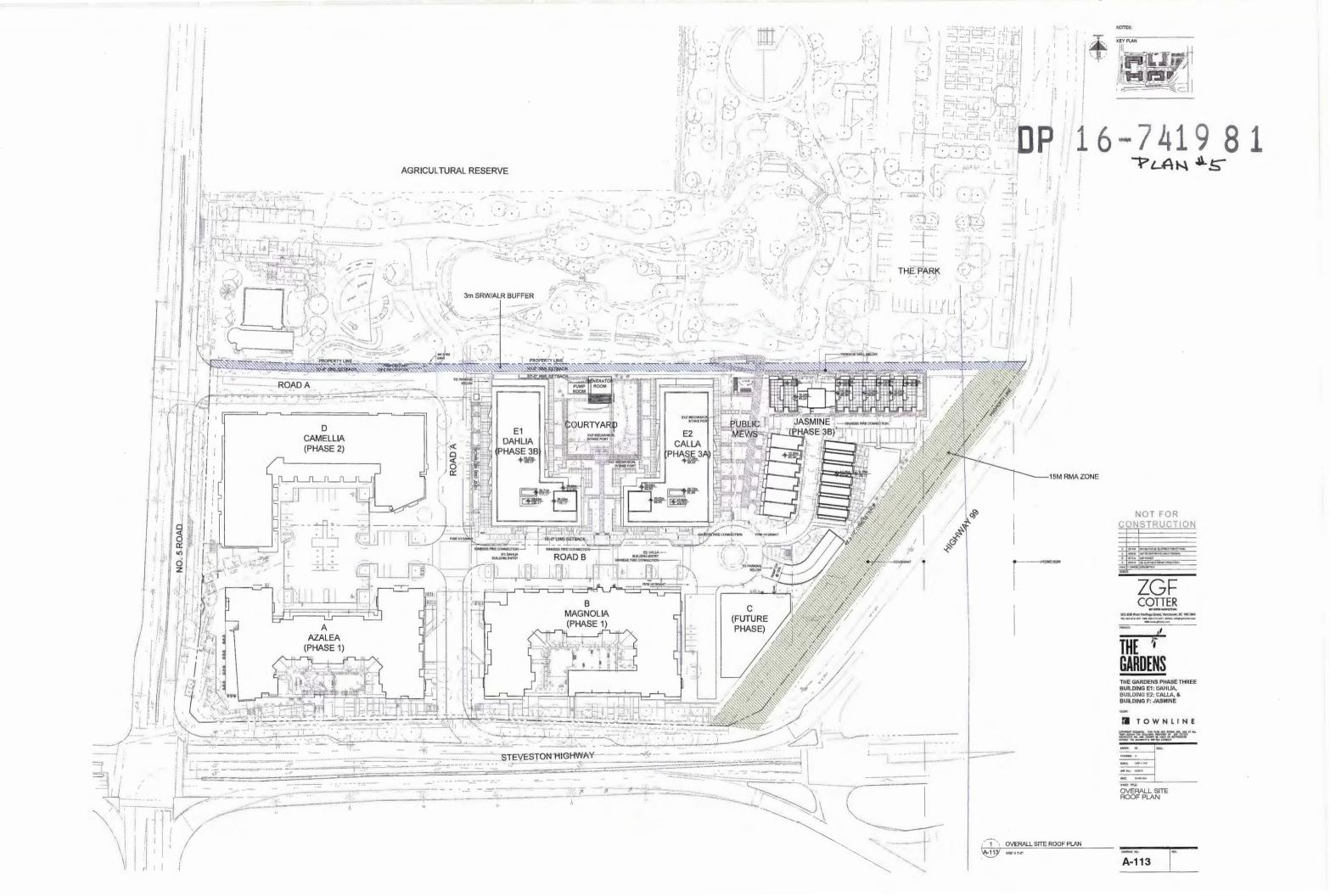


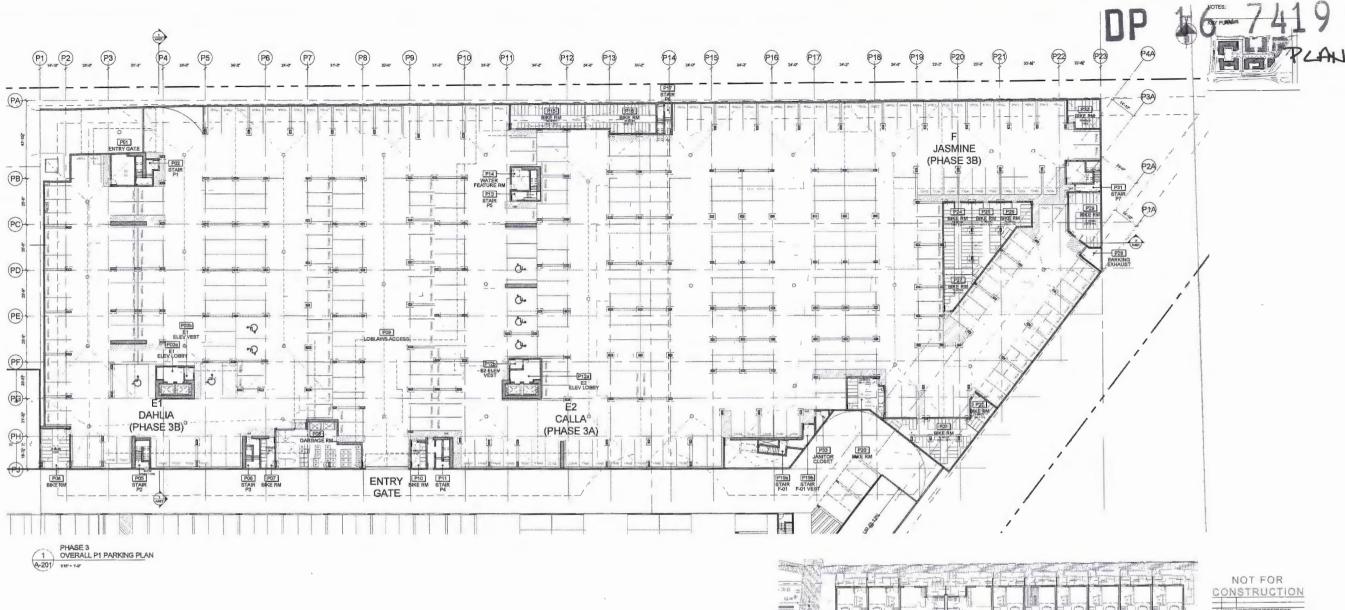






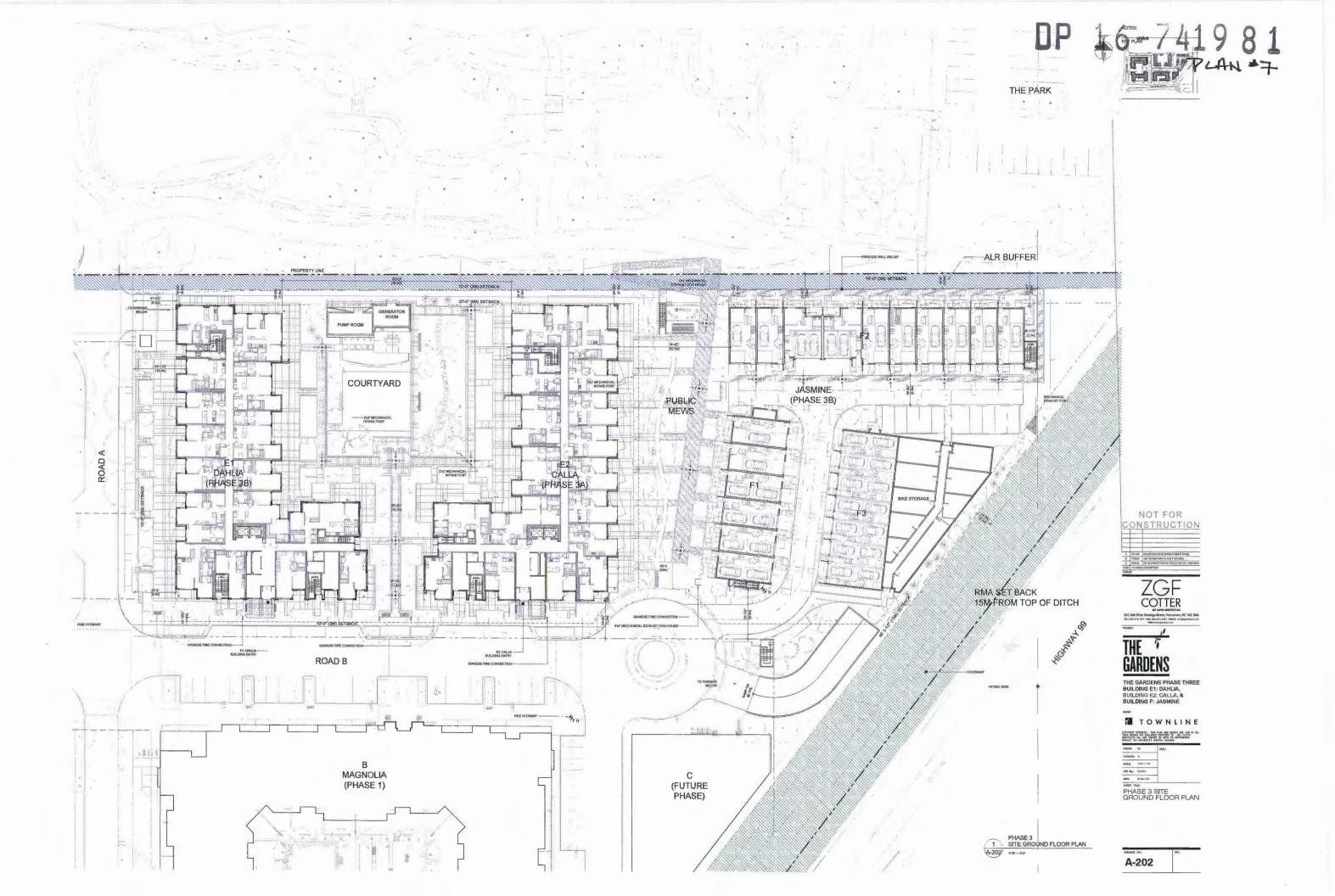


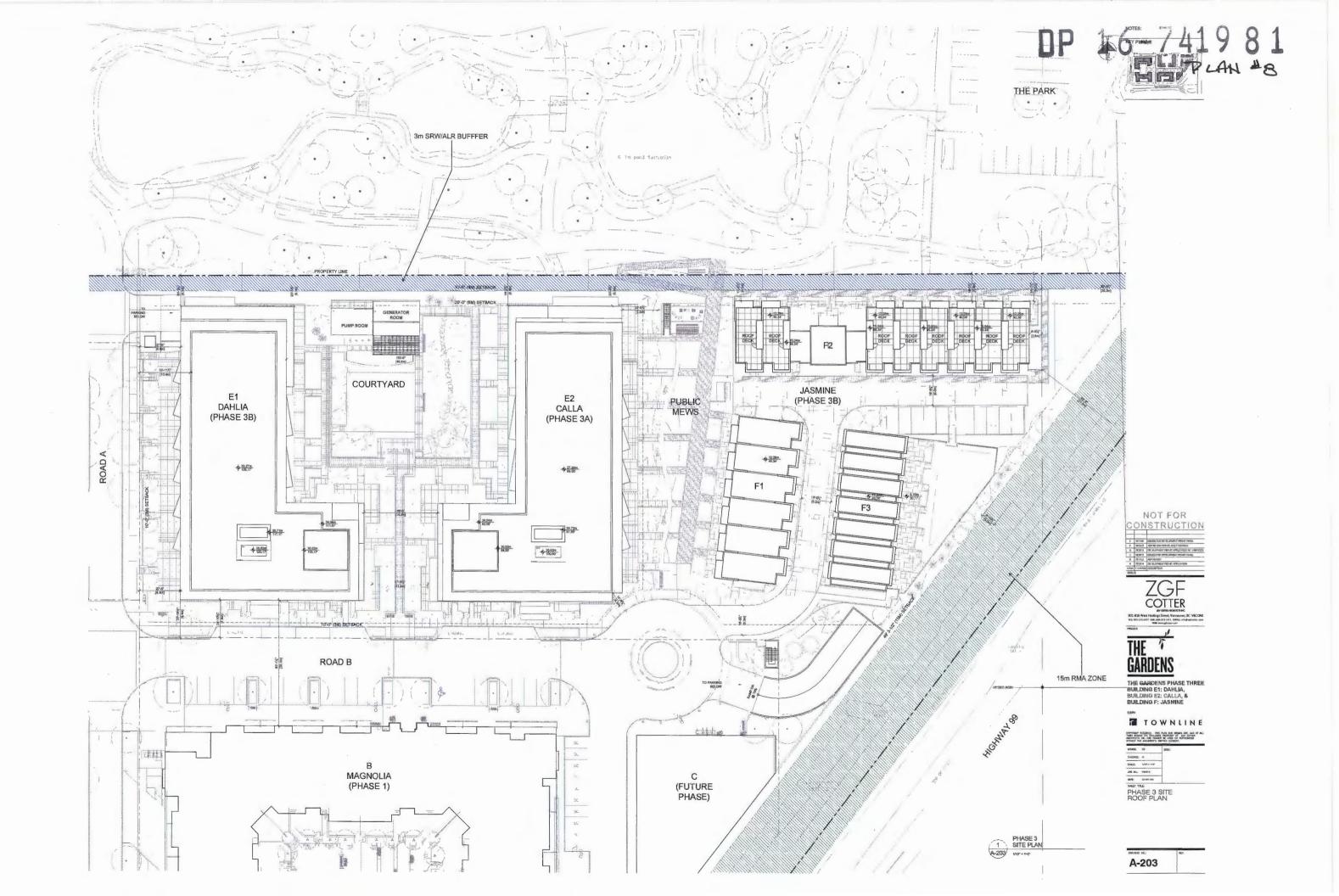


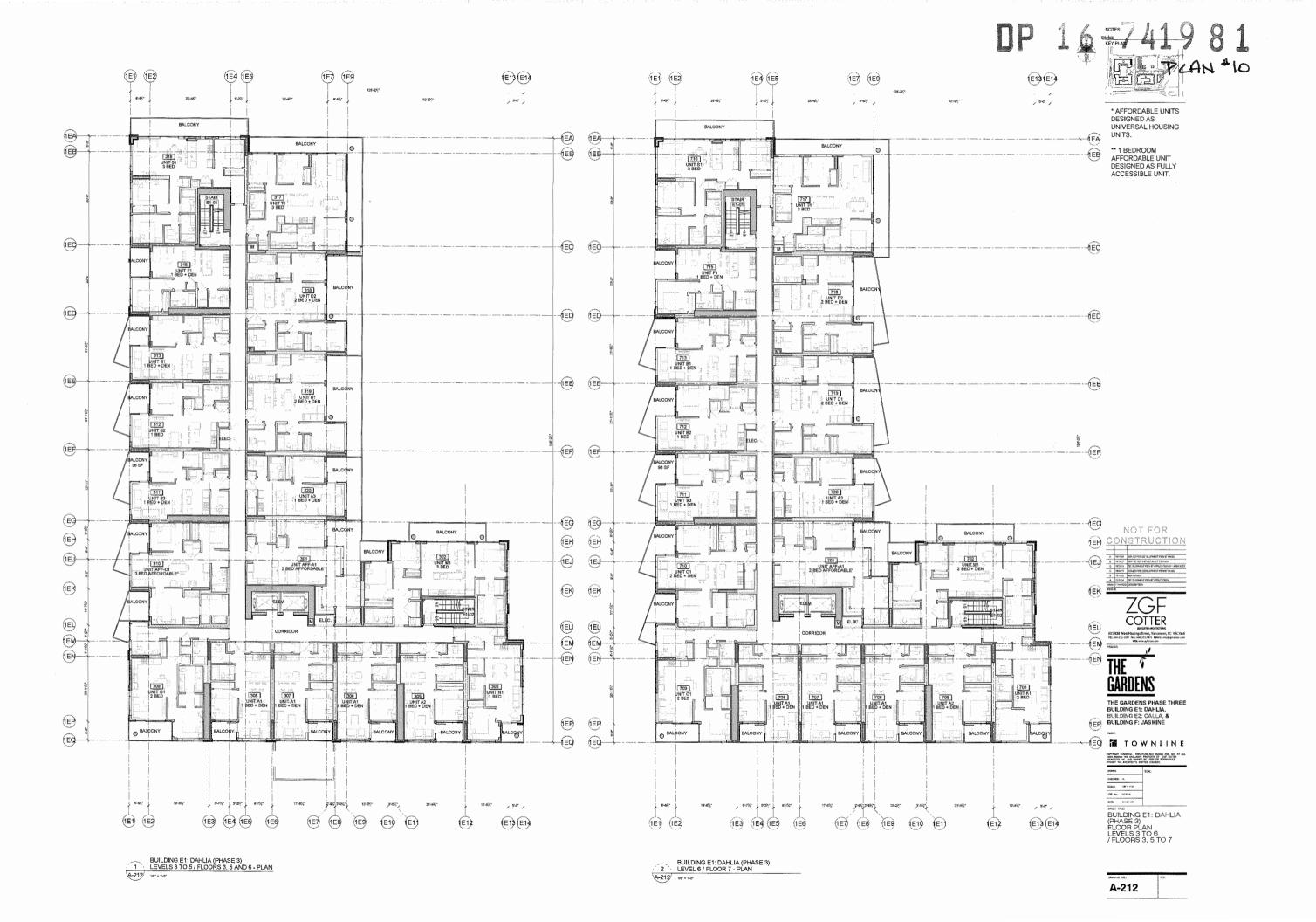


NOT FOR CONSTRUCTION

| To write the second second

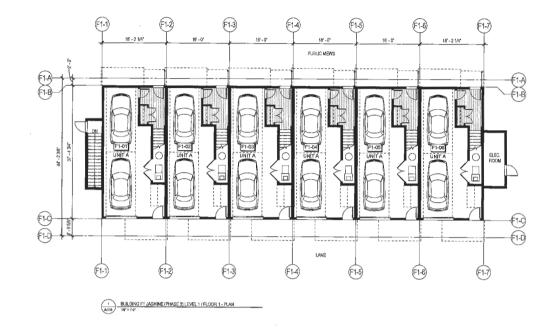


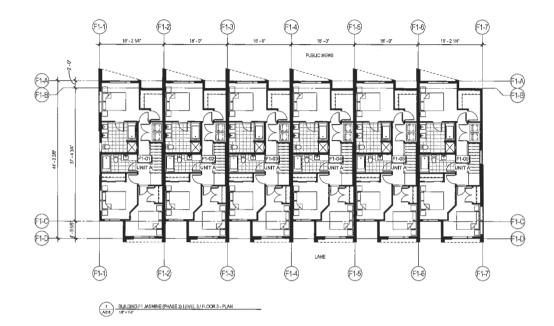


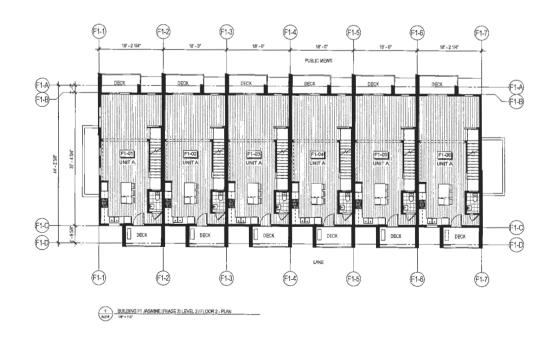


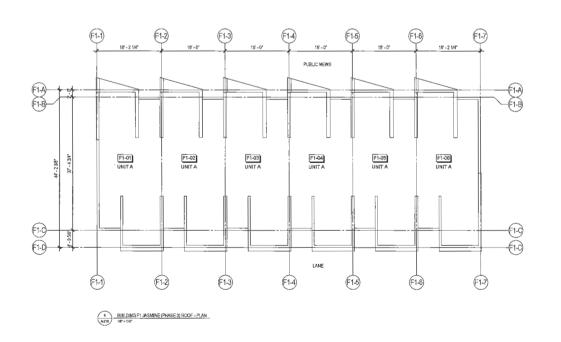









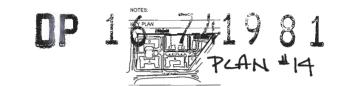










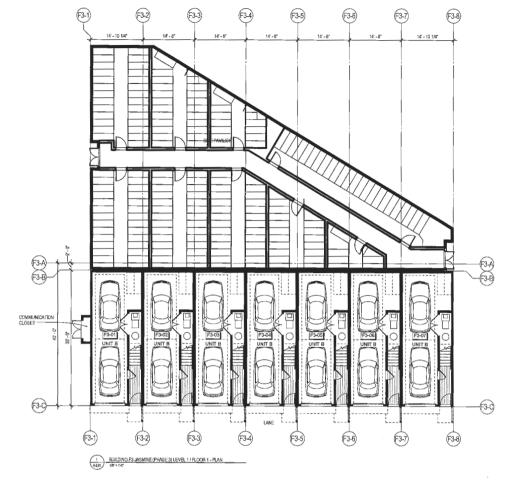


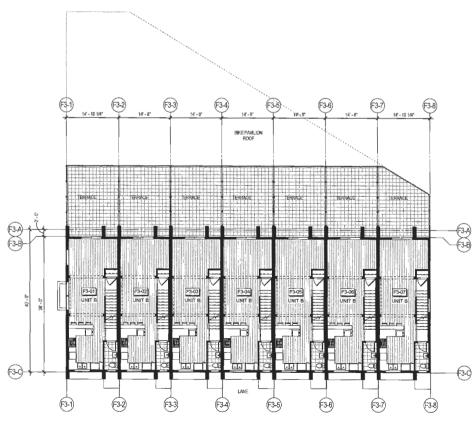




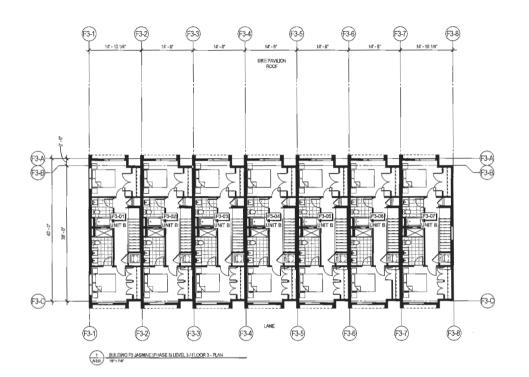


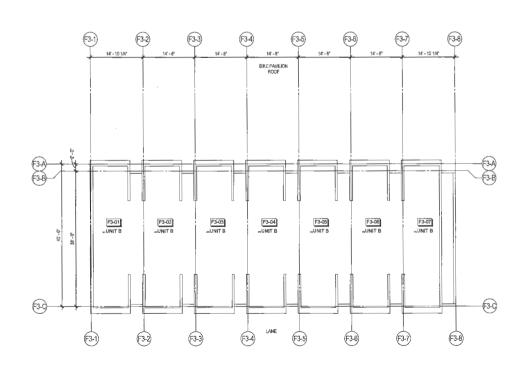






BUILDING F3 JASMINE (PHASE 3) LEVEL 2 / FLOOR 2 - PLAN





NOT FOR CONSTRUCTION



BUILDING F3 JASMINE (PHASE 3) ROOF - PLAN



риляюно. A-220









PLAN 19

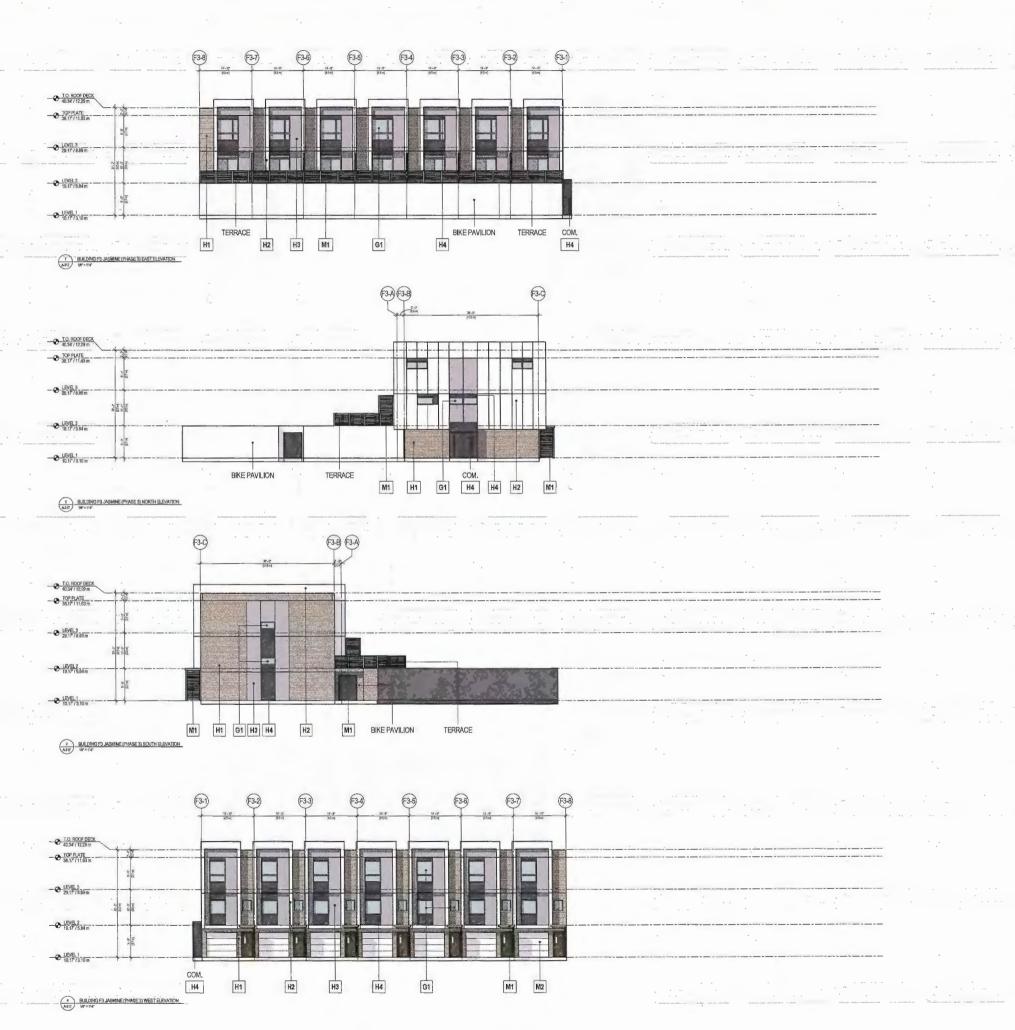
NOT FOR

CONSTRUCTION

ZGF

STATE OF STREET AND STREET AND STREET AND STREET AND STREET ASSESSMENT AND STREET ASSESSMENT AND STREET ASSESSMENT AND STREET ASSESSMENT ASSESS

GARDENS



BUILDING F: JASMINE MATERIAL LEGEND

B1 - BRICK TEXTURED FINISH (REDONDO

G1 - VINYL WINDOWS (WHITE TRIM) G2 - GLASS GUARDRAIL

M1 - METAL SCREENING/DETAILING M2 - GARAGE DOOR

PLAN \$20

NOT FOR CONSTRUCTION



THE GARDENS PHASE THREE BUILDING E1: DAHLIA, BUILDING E2: CALLA, & BUILDING F: JASMINE

TOWNLINE THE PERSON NAMED IN COLUMN TWO IS NOT THE OWNER. 06/01 DC MAN
04/01/03 JL
04/01/03 JL
04/01/03 JR** 0 T-O*

44/01/03/05
04/01 - 2019/11/04

34/07/07/0

BUILDING F3 JASMINE (PHASE 3) ELEVATIONS



1 SITE ELEVATION A-A
A-401 2/64°= 1-0*

KEY PLAN

PHASE 3B PHASE 3A PHASE 3B 10' [3m] SETBACK BUILDING D: CAMELLIA (PHASE 2) ROAD A BUILDING E1: DAHLIA (PHASE 3B) COURTYARD BUILDING E2: CALLA PUBLIC MEWS BUILDING F: JASMINE LANDSCAPED TO HIGHWAY 99 (PHASE 3A) (PHASE 3B) BUFFER THE GARDENS T.O. MECH PIN PARAPET 1.0 MECH PENT, PARAPET T.O. PARAPET ------T.D. ROOF 109,17 / 33,28m LEVEL 10 / FLOOR 1 T.O. PARAPET MAX BUILDING HEIGHT 25M FROM
T.O. PARKADE STRUCTURE MARKET MARKET
RESIDENTIAL RESIDENTIAL MAX, BUILDING HEIGHT 25 M FROM THE GARDENS PHASE THREE BUILDING E1: DAHLIA, BUILDING E2: CALLA, & BUILDING F; JASMINE 1.0, ROOF 69,507 / 27,28/m LEVEL 9 / FLOOR 10 MARKET MARKET
RESIDENTIAL RESIDENTIAL 16.847.24.03m 17,67 / Z3,67m MARKET RESIDENTIAL MARKET RESIDENTIAL MARKET RESIDENTIAL MARKET RESIDENTIAL MARKET RESIDENTIAL LEVEL 7 / FLOOR 8 SB,17/20,78m MARKET RESIDENTIAL 58,00' / 17,68m LEVEL 6 / FLOOR 7 Sker / 17,88m TOWNLINE MARKET RESIDENTIAL LEVEL-5/FLCOR 6 48.17/14.88m LEVEL 5/FLOOR 6 49 MARKET MARKET RESIDENTIAL MARKET RESIDENTIAL COPPRINT RESERVED. THE FLAN AND DESIGN ARE, AND AT ALL THIS REDAM THE ENGLISHE PROPERTY OF JUST COTTON ARCHITECTS ME, AND CONNETT HE USED OR REPROSUCED MARKET RESIDENTIAL LEVEL 4 / FLOOR 5 4 LEVEL 4/FLOOR 5 MARKET RESIDENTIAL MARKET RESIDENTIAL LEVEL 3/FLOOR 3 \$ LEVEL 3 / FLOOR 3 MARKET MARKET RESIDENTIAL LEVEL 2 / FLOOR 2 LEVEL 2/FLOOR 2 MARKET MARKET RESIDENTIAL LEVEL 1 10.17 / 3.10m 16VP, 1/FLOOR 1 1 1017 / 3 16m 1 10.17/3.10m JOS ROJ YZXIIS SHET TITLE
SITE ELEVATIONS AND
SECTIONS

2 SITE SECTION A-A
4-401 3887-1107

A-401

NOT FOR CONSTRUCTION

DP 16-741981 TLAN 22



SETBACK LOTLINE KEY PLAN TO STEVESTON HIGHWAY BUILDING E1: DAHLIA (PHASE 3B) BUILDING B: MAGNOLIA (PHASE 1) TO PARK ROAD B TO MECH CHILLER TO MECH PAI PAPAPET +TO MANNET ↑ TO BOOF MARKET RESIDENTIAL + LET 10/FLOOR 11 MARKET RESIDENTIAL MARKET RESIDENTIAL MAX, BUILDING HEIGHT 25 M FROM T,O, PARKADE STRUCTURE MARKET RESIDENTIAL MARKET RESIDENTIAL

MARKET RESIDENTIAL

MARKET RESIDENTIAL

MARKET RESIDENTIAL

MARKET RESIDENTIAL

MARKET RESIDENTIAL

MARKET RESIDENTIAL

MARKET RESIDENTIAL

MARKET RESIDENTIAL \$1500 \$17LOOR \$ HESIDENTIAL

MARKET

MARKET

MARKET

MARKET

MARKET

MARKET

MARKET

RESIDENTIAL

MARKET

RESIDENTIAL

MARKET

RESIDENTIAL

MARKET

MA BUILDING B HEIGHT +10-00.7/9.00R E -ALPHO STROOK ♦ LEVE TUPLDOR € ALF-ELZIPLONE 1 \$15-91-2/11.00A 2_ 4 P1 -0,728 e

2 SITE SECTION B-B
A-401 1/32*= 1-47



Building C

Bulkings E and F are residential and provide a transition from the mixed use development to the south (The Urban Villagello the future public park to the north. The street oriented units at Bulding E are more urban in character as a response to the development clarass the street. Raised planters, metal patio gates, and address piers embelish the entry sequence to these street oriented units.

Building B

Building EAmenity Gorden
Two "L'shape buildings (Building E1 and E2) enclose a large semi-private courtyord. This amenity garden
contains a water treature, a simple sheel of lawn, a summer flower garden, a kid's pay area, and a dining area that
offords residents the opportunity to be cuitate and meet their neighbours. Large semi-private potios adjacent the
building perimeter cole encourage outdoor hing.

Pedestrian Mews
Localed between Buildings E2 and F a 10¹/3m wide public porthway connects the Liban Village and surrounding
neighbourhood to the future public park to the north. A freits structure with seating and way finding at the south end
of the Mews guides pedestrians north to a park overlook with a freits and seating. From here a series of stats and ramps
connects the Mews to the future park to the north. Generous patios on the east side of Building E2 and the west side of
Building F provide good oversight of the Pedestrian Mews.

Northern Properly Line
There are several differing conditions along the north properly line of buildings E and F as a means to provide
some volation to the properly edge. In front of building E1 the landscape steps at the edge of the parking
garage, and then slopes down to the future public park. In front of building E2 the landscape again steps at the
edge of the parking.

A 3m Agricultural Land Reserve has been protected and enchanced along the entire North edge of the site. Public access is discouraged using a variety of thomy, attractive and hardy trespass inhibiting plants. A retaining wall along the property life ads oliscouragés access, while a row of cohorecter planting will accessed over the wall, softening the edge. Where possibile on park property the landscape can also slope up to meet the property line and reduce the height of the wall. A 35 th metal fence set behind the ALR boundary will further discourage pedestrian encroachment into this space.

Along the property line north of building F lhere is a 4/1.2m wide access path (to the townhause entries) with planting either side.

Eastern Properly Line Riparian Zone
Along the eastern properly line there is a riparian selback. This area will be planted as per the recommendation of
the environmental consultant. The existing hedge will be protected and retained, and an existing gap in the hedge
will be planted with a similar species. Earge native confidences trees are also proposed to be planted in the Aparton
zone as a meant to buffer the highway.

Sustainability
The kandscape will utilize a high efficiency drip inigation system and plants that are drought tolerant in order to reduce the use of potable water. Shade trees and plantling have been maximized to reduce the amount of constructive surfaces that heat up and contribute to the heat bland effect. Soil depths of 12-30" over the suspended slob will slow starm water runoff.

Plant Material
Plant material will vary throughout the project. Along the street perimeter evergreen shrubs and
hedging, as well as small trees will buffer the sidewalk from the ground floor units. Smillarly
evergreen hedging and medium sized shade trees are proposed to buffer ground floor units from
the pedestrian mews.



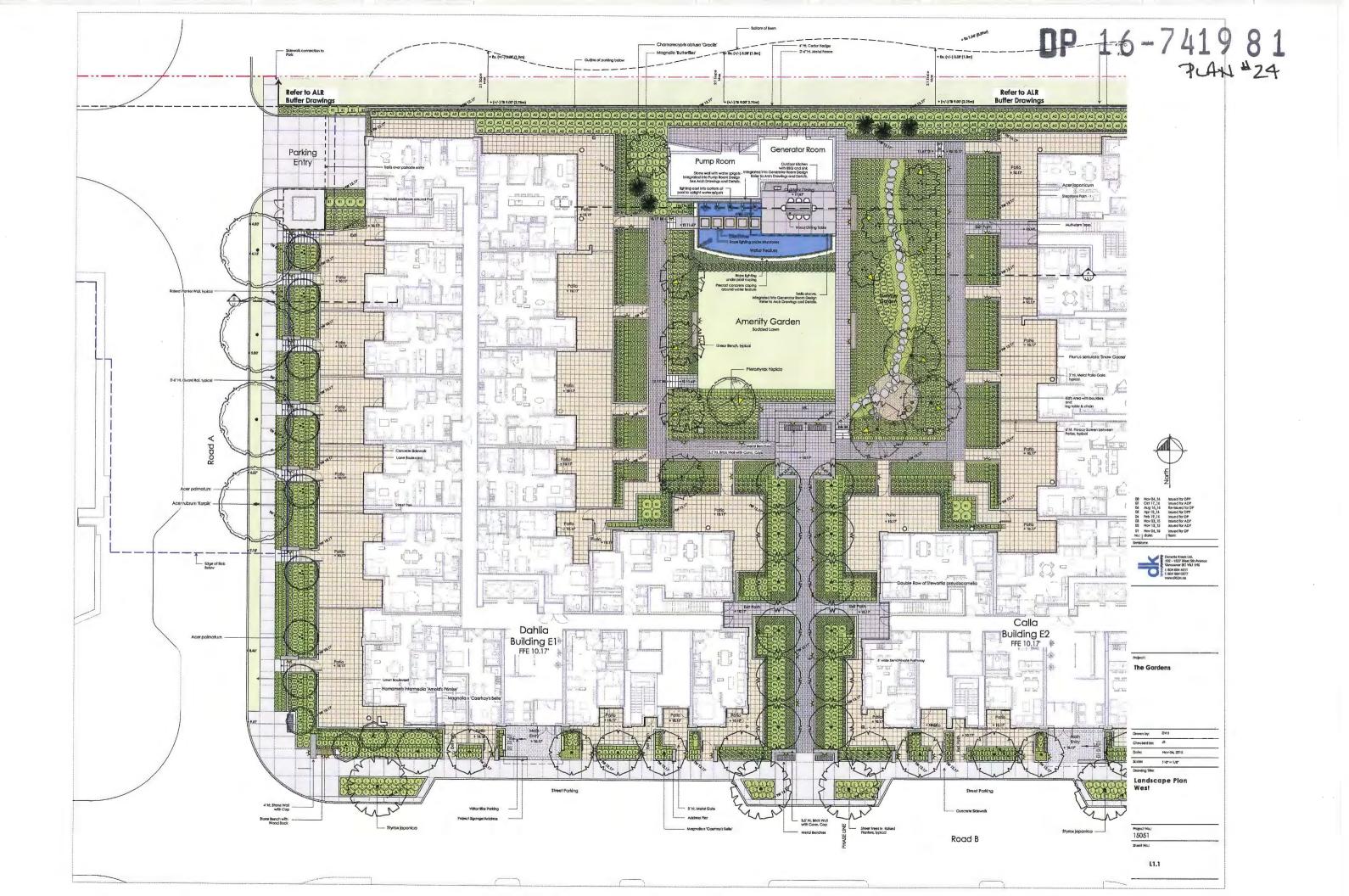


Drawn by: DVH Checked by: B Nov 04, 2015

Overall Landscape Plan

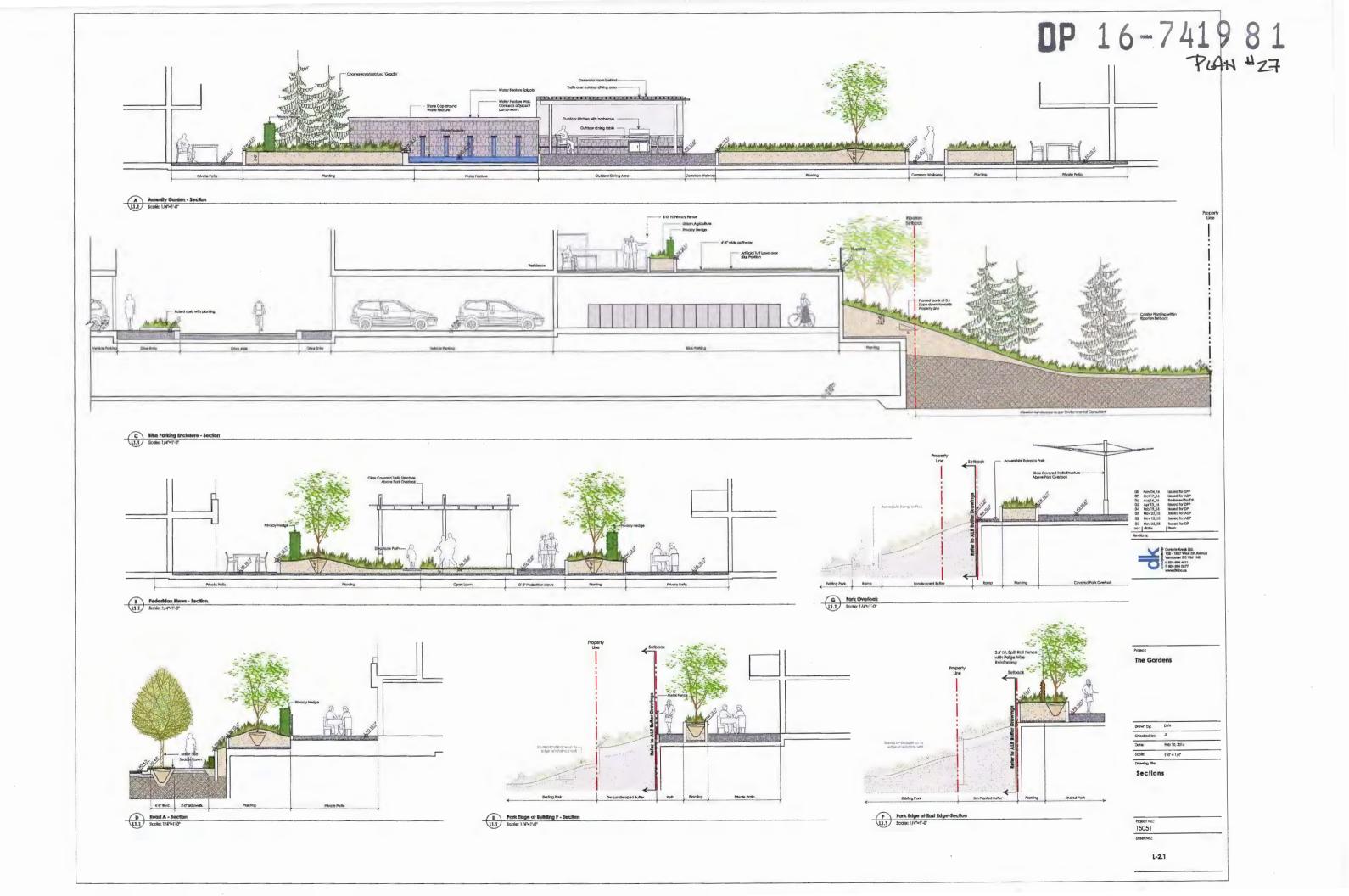
Project No.:

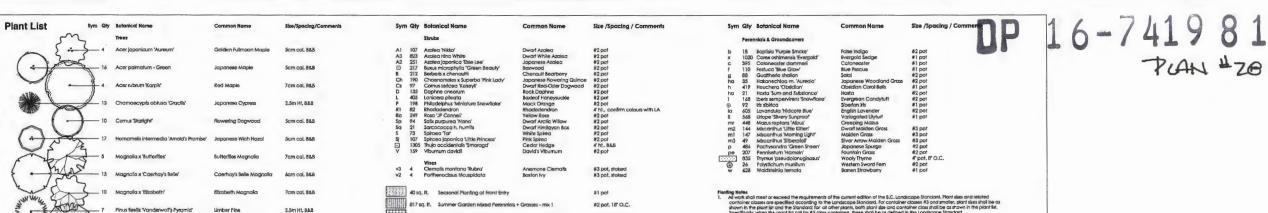
L1.0

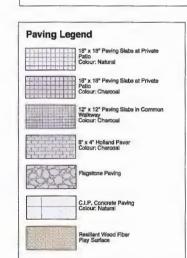












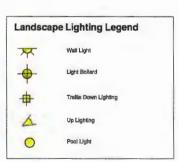
Precedent Images

Common Space with Water Feature

Common Space Paths and Planting

Summer Flower Garden

Pavilion Trellis at Park Overlook



817 sq. ft. Summer Garden Mixed Perennials + Grasses - mix 1 #2 pot, 18" O.C. 688 sq. ft. Summer Garden Mixed Perennials + Grasses - mix 2 #2 pot, 18" O.C. 170 sq. ft. Urban Agriculture Herb Mix #1 pot, 12 O.C. #1 pot, 18" O.C. #1 pot, 18" O.C. #1 pot, 18" O.C.

Common Space with Water Feature

Street Level Unit Entries

Public Zig-zag Acessible Ramp to Park

Cantilevered Trellis

ummin MINISTER









All Soft Landscape Areas' are to be highered with a high efficiency design build intigation system. Design of intigate submitted to consultant and reviewed prior to installation. The intigation system design and installation shall be in a intigation industry of 85 Denadards and Colosines.

Obtain Consultant review and acceptance of growing medium samples and test results prior to delivery to site as per los specifications.







Private Patios Adjacent to Public Pathway





Outdoor Dining





Open Lawn Recreational Space

s

Dorman Krouk Lid.

102 - 1637 Whisi Sth Aven
102 - 1637 Whisi Sth Aven
103 - 1636 463 4631
11: 604 664 4637
Week Little CB

Drawn by:	DVH
Checked by:	13
Dote:	Nov 04, 2015
Scole:	N/A
Drawing Title:	
	/ Materials

L-3.0

Project No.: 15051



Linear Wood Bench



ADDED SHADOWS CAST BY THE PROPOSED 10-STOREY E1: DAHLIA

SHADOWS CAST BY THE ORIGINAL 8-STOREY E1: DAHLIA



JUNE 21 @ 9AM

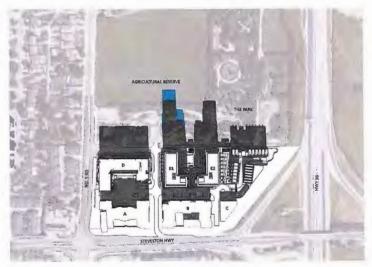
JUNE 21 @ NOON



MARCH/SEPTEMBER 21 @ 9AM

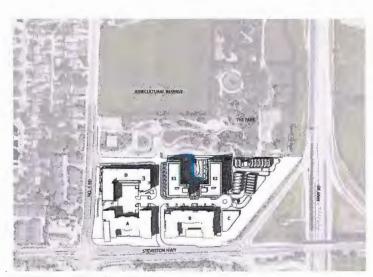


MARCH/SEPTEMBER 21 @ NOON



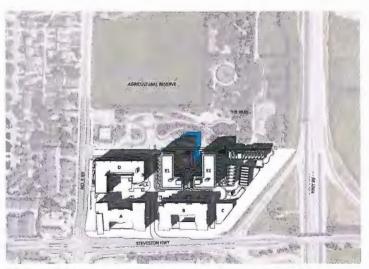
DECEMBER 21 @ NOON

DECEMBER 21 @ 9AM

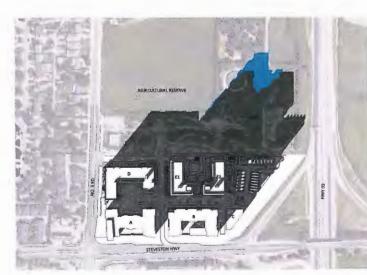


The state of the s

JUNE 21 @ 3PM



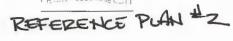
MARCH/SEPTEMBER 21 @ 3PM

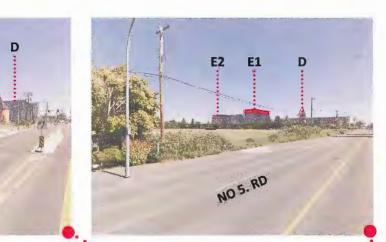


DECEMBER 21 @ 3PM



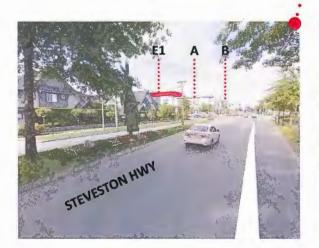
DP 16 NOTES: 7419 8 1












E2 E1









Complete Section 195 on the self State (1), we of it is a self State (1), which self is in self State (1), which self is in self State (1), which self is in self State (1), which is self State (1)

PEFERENCE PLAN 3



P. 1









SEAWAY RD



ZGF COTTER 26 GDELAGORICO DE

THE GARDENS THE GARDENS PHASE THREE BUILDING E1: DAHLIA, BUILDING E2: CALLA, & BUILDING F: JASMINE

TOWNLINE

CONTROL NOT THE MALE OF STATE OF STATE

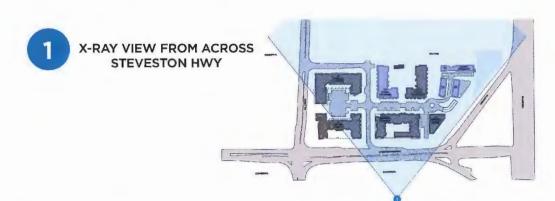
CONTROL NOT THE STATE OF STATE OF STATE

CONTROL NOT THE STATE OF STATE OF STATE


CONTROL NOT THE STATE

CONTROL NOT THE

REFERENCE PULL 44

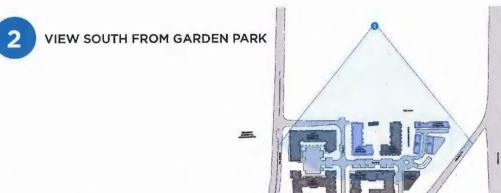


KEY PLAN




HEIGHT INCREASE





KEY PLAN



HEIGHT INCREASE

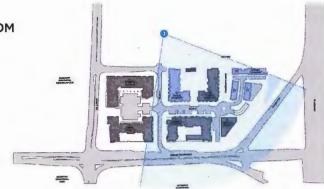


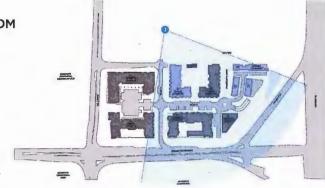


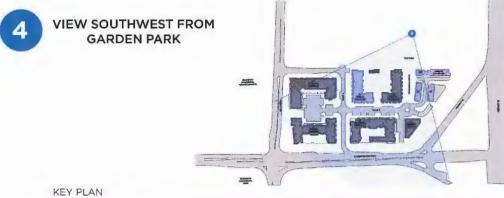
REFERENCE PLAN #5

VIEW SOUTHEAST FROM GARDEN PARK

KEY PLAN











HEIGHT INCREASE



HEIGHT INCREASE




NOT FOR CONSTRUCTION THE GARDENS PHASE THREE BUILDING E1: DAHLIA, BUILDING E2: CALLA, & BUILDING F: JASMINE

TOWNLINE

PETERSHICE PAN 46







HEIGHT INCREASE





KEY PLAN







THE GARDENS

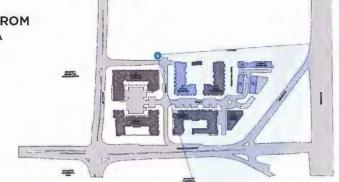
THE GARDENS PHASE THREE BUILDING E1: DAHLIA, BUILDING E2: CALLA, & BUILDING F: JASMINE

TOWNLINE


CONTROL OF THE CONTRO

DEFERENCE PLAN #7





KEY PLAN









DUMN OF SEAL SOURCE STORE STORE STALL SOURCE SEAL SOUR


THE GARDENS PHASE THREE BUILDING E1: DAHLIA, BUILDING E2: CALLA, & BUILDING F: JASMINE

TOWNLINE

NOT FOR CONSTRUCTION





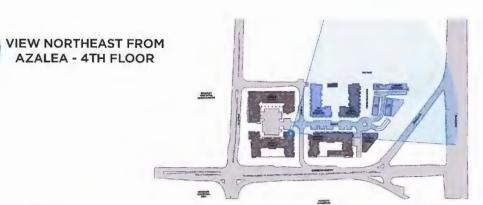


HEIGHT INCREASE



PROPOSAL

REFERENCE PLAN #8







HEIGHT INCREASE





KEY PLAN



HEIGHT INCREASE





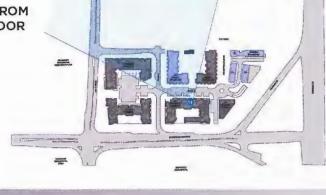
THE GARDENS PHASE THREE BUILDING E1: DAHLIA, BUILDING E2: CALLA, & BUILDING F: JASMINE

TOWNLINE

REPERENCE PLAN L9

VIEW NORTHWEST FROM MAGNOLIA - 4TH FLOOR

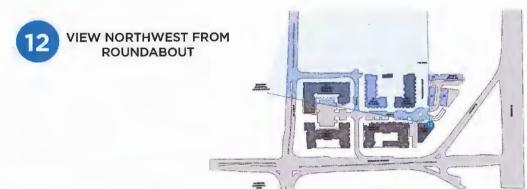






HEIGHT INCREASE





KEY PLAN



HEIGHT INCREASE



NOT FOR CONSTRUCTION

ZGF COTTER as some intermediate 901-868 Went Healing Stores, Vensouver, IC VEC DAS We 400-27-0197 May 84-207-247. Debts in highly relaterate

THE GARDENS

THE GARDENS PHASE THREE BUILDING E1: DAHLIA, BUILDING E2: CALLA, & BUILDING F: JASMINE

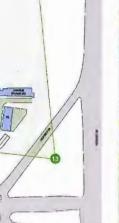
TOWNLINE

SOUR PLANSIERS SOURCE S

PETERENCE PURM 10

AERIAL VIEW NORTHWEST FROM HWY 99







KEY PLAN

PROPOSAL





KEY PLAN



PROPOSAL

NOT FOR CONSTRUCTION

THE GARDENS PHASE THREE BUILDING E1: DAHLIA, BUILDING E2: CALLA, & BUILDING F: JASMINE

TOWNLINE

X.	7
NIA	
V837h5	
2014911/04	
	VEXTIS

REFERENCE PLAN #11

15 VIEW OF ENTRANCE TO PEDESTRIAN MEWS





VIEW NORTH ALONG PEDESTRIAN MEWS

KEY PLAN





PETERENCE PALL IZ

VIEW SOUTHWEST FROM GARDEN PARK PERSONAL PROPERTY OF THE PERSON OF T SCHOOL ST. KEY PLAN



NOT FOR CONSTRUCTION

THE GARDENS

THE GARDENS PHASE THREE BUILDING E1: DAHLIA, BUILDING E2: GALLA, & BUILDING F: JASMINE

TOWNLINE